

Model Minimum Uniform Crash Criteria

Fourth Edition (2012)

MMUCC Guideline Contents

Ex	xecutive Summary	vi
In	ntroduction	viii
M	1MUCC Data Elements	1
	Data Elements Collected at Scene	1
	Crash Data Elements	1
	C1. Case Identifier	1
	C2. Crash Classification	2
	C3. Crash Date and Time	3
	C4. Crash County	3
	C5. Crash City/Place (political jurisdiction)	4
	C6. Crash Location	4
	C7. First Harmful Event	5
	C8. Location of First Harmful Event Relative to the Trafficway	6
	C9. Manner of Crash/Collision Impact	7
	C10. Source of Information	7
	C11. Weather Conditions	7
	C12. Light Condition	8
	C13. Roadway Surface Condition	9
	C14. Contributing Circumstances, Environment	9
	C15. Contributing Circumstances, Road	10
	C16. Relation to Junction	11
	C17. Type of Intersection	12
	C18. School Bus-Related	12
	C19. Work Zone-Related (Construction/Maintenance/Utility)	12
	Vehicle Data Elements	14
	V1. Motor Vehicle Identification Number (VIN)	14
	V2. Motor Vehicle Unit Type and Number	14
	V3. Motor Vehicle Registration State and Year	14
	V4 Motor Vehicle License Plate Number	15

	V5. Motor Vehicle Make	15
	V6. Motor Vehicle Model Year	15
	V7. Motor Vehicle Model	16
	V8. Motor Vehicle Body Type Category	16
	V9. Total Occupants in Motor Vehicle	17
	V10. Special Function of Motor Vehicle in Transport	17
	V11. Emergency Motor Vehicle Use	18
	V12. Motor Vehicle Posted/Statutory Speed Limit	18
	V13. Direction of Travel Before Crash	18
	V14. Trafficway Description	19
	V15. Total Lanes in Roadway	19
	V16. Roadway Alignment and Grade	20
	V17. Traffic Control Device Type	20
	V18. Motor Vehicle Maneuver/Action	21
	V19. Vehicle Damage	22
	V20. Sequence of Events	23
	V21. Most Harmful Event for this Motor Vehicle	25
	V22. Bus Use	26
	V23. Hit and Run	27
	V24. Towed Due to Disabling Damage	27
	V25. Contributing Circumstances, Motor Vehicle	27
	V26. Motor Carrier Identification**	28
	V27. Gross Vehicle Weight Rating / Gross Combination Weight Rating**	29
	V28. Vehicle Configuration**	30
	V29. Cargo Body Type**	30
	V30. Hazardous Materials (Cargo Only)**	31
Ρ	erson Data Elements	32
Le	evel 1: All Persons Involved	32
	P1. Name of Person Involved	32
	P2. Date of Birth	32
	P3. Sex	33

P4. Person Type	33
P5. Injury Status	34
Level 2: All Occupants	35
P6. Occupant's Motor Vehicle Unit Number	35
P7. Seating Position	35
P8. Restraint Systems / Motorcycle Helmet Use	36
P9. Air Bag Deployed	37
P10. Ejection	37
Level 3: All Drivers	38
P11. Driver License Jurisdiction	38
P12. Driver License Number, Class, CDL and Endorsements**	38
P13. Speeding Related	40
P14. Driver Actions at Time of Crash	40
P15. Violation Codes	41
P16. Driver Distracted By	41
Level 4: All Drivers and Non-motorists	42
P17. Condition at Time of the Crash	42
P18. Law Enforcement Suspects Alcohol Use	43
P19. Alcohol Test	43
P20. Law Enforcement Suspects Drug Use	44
P21. Drug Test	44
Level 5: Non-Motorists (includes occupants of motor vehicles not in transport and occupants of non-motor vehicle transportation devices)	
P22. Non-Motorist Number	45
P23. Non-Motorist Action/Circumstance Prior to Crash	45
P24. Non-Motorist Actions/Circumstances at Time of Crash	46
P25. Non-Motorist Location at Time of Crash	47
P26. Non-Motorist Safety Equipment	47
P27. Unit Number of Motor Vehicle Striking Non-Motorist	48
Level 6: All Injured	48
P28. Transported to First Medical Facility By	48

Derived and Linked Data Elements	49
Crash Data Elements Derived From Collected Data	49
CD1. Crash Severity	49
CD2. Number of Motor Vehicles Involved	50
CD3. Number of Motorists	50
CD4. Number of Non-Motorists	50
CD5. Number of Non-Fatally Injured Persons	51
CD6. Number of Fatalities	51
CD7. Alcohol Involvement	51
CD8. Drug Involvement	52
CD9. Day of Week	52
Person Data Elements Derived From Collected Data	52
PD1. Age	52
Person Data Elements Obtained After Linkage to Other Data	53
Level 3: All Drivers	53
PL1. Driver License Restrictions	53
PL2. Driver License Status	54
PL3. Drug Test Result	55
Level 6: All Injured Persons	55
PL4. Injury Area	55
PL5. Injury Diagnosis	56
PL6. Injury Severity	56
Roadway Data Elements Obtained After Linkage to Other Data	57
RL1. Bridge/Structure Identification Number	57
RL2. Roadway Curvature	58
RL3. Grade	58
RL4. Part of National Highway System	59
RL5. Roadway Functional Class	59
RL6. Annual Average Daily Traffic	60
RL7. Widths of Lane(s) and Shoulder(s)	60
RL8. Width of Median	60

RL9. Access Control	61
RL10. Railway Crossing ID	61
RL11. Roadway Lighting	62
RL12. Pavement Markings, Longitudinal	62
RL13. Presence/Type of Bicycle Facility	63
RL14. Traffic Control Type at Intersection	63
RL15. Mainline Number of Lanes at Intersection	64
RL16. Cross-Street Number of Lanes at Intersection	64
RL17. Total Volume of Entering Vehicles	65
Glossary	66
Acronyms	66
MMUCC Data Element Attribute Terminology	67
Appendix A: MMUCC 2011-2012 Expert Panel Members Contact list	98
Appendix B: Summary of Changes to the MMUCC Guideline, 3 rd Edition (2008)	102
Appendix C: Date and Time Formats	112
Appendix D: State, Province and FIPS Codes	113
Appendix E: Diagram of the Trafficway	115
Appendix F: Manner of Collision	116
Appendix G: Diagram of an Interchange	119
Appendix H: Diagram of an Intersection	120
Appendix I: Diagrams of a Work Zone Area and Toll Booth/Plaza Area	121
Appendix J: Clockpoint Diagrams for Different Types of Motor Vehicles	123
Appendix K: Definitions for Truck Configurations and Placards	124
Appendix L: Sequence of Events Examples	128
Appendix M: Air Bags Diagram	131
Appendix N: Seating Position	132

Executive Summary

The purpose of the Model Minimum Uniform Crash Criteria (MMUCC) is to provide a dataset for describing crashes of motor vehicles in transport that will generate the information necessary to improve highway safety within each State and nationally.

Statewide motor vehicle traffic crash data systems provide the basic information necessary for effective highway and traffic safety efforts at any level of government – local, State, or Federal. State crash data are used to perform problem identification, establish goals and performance measures, allocate resources, determine the progress of specific programs, and support the development and evaluation of highway and vehicle safety countermeasures. Unfortunately, the use of State crash data is often hindered by the lack of uniformity between and within States.

MMUCC represents a voluntary and collaborative effort to generate uniform crash data that are accurate, reliable and credible for data-driven highway safety decisions within a State, between States, and at the national level.

MMUCC was originally developed in response to requests by States interested in improving and standardizing their State crash data. Lack of uniform reporting made the sharing and comparison of State crash data difficult. Different elements and definitions resulted in incomplete data and misleading results.

MMUCC recommends voluntary implementation of a "minimum set" of standardized data elements to promote comparability of data within the highway safety community. It serves as a foundation for State crash data systems.

Efforts to standardize crash data have increased since MMUCC was originally recommended as a voluntary guideline in 1998. More and more States included MMUCC in their data review process as they sought to revise their crash report forms. The American National Standards Institute (ANSI) Standard D16.1-2007 Manual on Classification of Motor Vehicle Traffic Accidents, Seventh Edition, and the ANSI Standard D20.1, Data Element Dictionary for Traffic Records Systems were both used to develop and update MMUCC.

Under the Safe, Accountable, Flexible, Efficient Transportation Equity Act: A Legacy for Users (SAFETEA-LU) States have been able to receive funds for crash data system improvements. In order to receive these SAFETEA-LU Section 408 grants, a State must certify that it has adopted and uses model data elements identified by the Secretary of Transportation or that it will use Section 408 grant funds toward adopting and using the maximum number of such model data elements as soon as practicable. The MMUCC elements were identified by US DOT as one set of model data elements that apply to

Section 408 (the other sets being the National Emergency Medical Services Information System [NEMSIS] for EMS data and the Model Inventory of Roadway Elements [MIRE] for roadway inventory data). In the next Congressional reauthorization, there is likely to be continued funding for data improvements, and States will be encouraged to use the funding for, among other things, adoption of MMUCC data elements to the extent practicable.

Implementation of MMUCC is a collaborative effort involving the Governors Highway Safety Association (GHSA), the Federal Highway Administration (FHWA), the Federal Motor Carrier Safety Administration (FMCSA), and the National Highway Traffic Safety Administration (NHTSA). The review and update of the MMUCC Guideline, 3rd Edition (2008) was structured to obtain maximum input from all sectors of the highway safety community. Over a 12-month period during 2011-2012, feedback was obtained from meetings, via the Web, email, and phone, before producing the MMUCC Guideline, 4th Edition (2012).

The MMUCC data elements represent a core set of data elements, most of which were being collected by the States before the first edition of the MMUCC Guideline was published. The 107 data elements contained in the MMUCC Guideline, 3rd Edition (2008) were revised in response to emerging issues and other highway safety needs. The fourth edition of the MMUCC Guideline contains 110 data elements.

The MMUCC Guideline, 4th Edition (2012) recommends that States implement all 110 data elements included in this document. To reduce the data collection burden, MMUCC recommends that law enforcement at the scene should collect 77 of the 110 data elements. From crash scene information, 10 data elements can be derived, while the remaining 23 data elements should be obtained after linkage to other State data files. States that are unable to link to other State data to obtain the MMUCC linked data elements should collect, at a minimum, those linked data elements that are feasible to collect on the crash report. At the same time, States should work to develop data linkage capabilities so they eventually are able to obtain, via linkage, all of the information to be generated by the MMUCC linked data elements.

Because State datasets and systems are difficult to implement or change, no changes will be made to the MMUCC Guideline, 4th Edition (2012) for five years. During this period, each of the data elements and their attributes will be monitored to determine their usefulness and reliability. The next planned update of the MMUCC Guideline is scheduled for 2017.

Introduction

Motor vehicle crashes are the leading cause of death for people under 35 in the United States. More than 30,000 people are killed and approximately 2.5 million are injured on the Nation's highways every year. Each of these events is described in a Police Accident Report (PAR) that law enforcement officials prepare daily.

Motor vehicle crash reporting provides valuable data to many different groups: the traffic engineer planning to resurface a road; the city planner developing safe school routes; the high school driver education teacher planning a curriculum; the public works director applying for a State grant for reconstructing a hazardous intersection; the police sergeant targeting selective enforcement; the motor vehicle administrator; the highway safety planner; and countless others who need timely, complete, and accurate motor vehicle crash information.

These stakeholders need high-quality data to develop policies and programs that will improve the safety and the operation of the Nation's roadway transportation network. Improving motor vehicle traffic crash data will help State and local agencies identify specific traffic safety problems, communicate safety issues to the public and media, make better programming and resource allocation decisions and enable better monitoring and program evaluation. Ultimately, better data will lead to safer roadways.

Although all States and localities collect crash data, there are many inconsistencies in the way they collect it. Data definitions vary, the number and type of data elements vary, and the threshold for collecting data varies from jurisdiction to jurisdiction. To bring greater uniformity to crash data collection and to provide national guidance to data collectors, the Model Minimum Uniform Crash Criteria (MMUCC) was first created in 1998 and then updated in 2003 and 2008.

For all editions of MMUCC, an expert panel was formed to oversee the development and revision of the data elements. There were also ample opportunities for public comment both at meetings and online. For the Fourth Edition, an expert panel met twice and also communicated via e-mail. A one-day session at the 2011 Traffic Records Forum was held to solicit comments on proposed MMUCC data elements. Comments were also submitted on the MMUCC website, www.mmucc.us. (For a complete listing of the Fourth Edition MMUCC Expert Panel, see Appendix A.)

What is MMUCC?

MMUCC is a guideline that presents a model minimum set of uniform variables or data elements for describing a motor vehicle crash. The use of MMUCC data elements will generate data that can be employed to make more informed decisions which will lead to improvements in safety and at the national, State and local levels. States are encouraged to adopt as many recommended MMUCC data

elements as possible when they next update their PARs.

Data elements were developed and incorporated into MMUCC if they were deemed necessary (needed for highway safety decision-making purposes) and comprehensive (included all aspects of the issue or problem being described). The MMUCC Guideline is based on two other data standards, ANSI D16 (for classifying motor vehicle traffic crashes) and ANSI D20 (for promoting uniformity in the transmission of records between jurisdictions). MMUCC has also been developed in close association with the National Highway Traffic Safety Administration's Fatality Analysis Reporting System (FARS) and National Automotive Sampling System (NASS), as well as the data elements mandated by the Federal Motor Carrier Safety Administration (FMCSA).

The use of MMUCC is voluntary. However, any State wishing to apply for Section 408 State Traffic Information System Improvement Grants must certify that it has adopted and uses the Model Data Elements, or that Section 408 grant funds it receives will be used toward adopting and using the maximum number of such Model Data Elements as soon as practicable. Since MMUCC is a minimum data set, States and localities may choose to collect additional motor vehicle crash-related data elements if they feel the data are necessary to enhance decision-making.

MMUCC does not present coding values for the data element attributes. States have the option of designing the content and format of their crash report as well as the most appropriate data collection system and data coding conventions to meet their needs.

The MMUCC Guideline is updated every four or five years to address emerging highway safety issues, simplify the list of recommended data elements, and clarify data definitions and other components of each data element. The next update is anticipated to be in 2017.

A summary of the changes in the 4th Edition to each data element is available in Appendix B.

Organization of MMUCC Data Elements

Each MMUCC data element includes a definition, a set of specific attributes and a rationale for why it is needed. Data elements are divided into four major groups that describe various aspects of a crash: crash, vehicle, person, and roadway.

MMUCC consists of data elements that are recommended to be captured at the crash scene, together with linked and derived data. From the crash scene information, additional data elements can be derived, which lessens the burden on law enforcement. Additional data elements are recommended through linkage to driver history, hospital and other health/injury data, and roadway inventory data. Each group of data elements has a unique identifier that describes what type of data element it is as well as whether it is derived or linked. Some data elements are marked with a double asterisk (**) to

indicate that these elements are mandated by FMCSA for qualifying crashes involving vehicles greater than 10,000 lbs. (gross vehicle weight rating or gross combination weight rating), buses, and vehicles transporting hazardous materials.

Reporting Threshold Recommended to Implement MMUCC

In addition to specifying the minimum set of uniform data elements that should be collected for motor vehicle traffic crashes, the MMUCC Guideline also indicates for which motor vehicle crashes MMUCC data should be collected. The MMUCC Guideline does so by setting the threshold for reporting the most significant motor vehicle crashes.

Without collection of data on the most important crashes, a State's or locality's data will paint an incomplete picture of the motor vehicle crash problem. Analysis of the data will be skewed as a result, and the jurisdiction may end up allocating resources inappropriately.

MMUCC recommends the following threshold for all motor vehicle crashes, both traffic and non-traffic, as necessary to generate the cases needed to improve highway safety:

- All crashes statewide involving death, personal injury, or property damage of \$1,000 or more should be reported and entered into a statewide database.
- Crash data should be reported for all persons involved (including the injured and non-injured).
- Each State should adopt a reporting threshold that is uniform and consistently implemented statewide.

MMUCC Crash Reporting Tools

A Model Minimum Uniform Crash Report (MMUCR) is being considered for development. Once finished and if approved for dissemination, the MMUCR will be made available for States to use. It is planned that the MMUCR would be offered as an electronic form built using the extensible markup language (XML) approved by the National Information Exchange Model. While the XML for the 4th Edition of MMUCC is not ready at the publication of this guideline, when it is released it will be made available on the MMUCC website – www.mmucc.us – and the XML for the 3rd Edition of the MMUCC data elements will be available there until then.

MMUCC Data Elements

DATA ELEMENT FORMAT

(Group + Type) Number. Data Element Name

Definition: Definition of the data element

Source: Data source (entered only for derived or linked elements)

Attributes: A bullet • highlights each attribute value. When there is more

than one value for the bullet, a square bullet • is used to highlight the name of the subfield or category. (Definitions for all attributes and values, except for commonly used terms, have

been included in the Glossary.)

Rationale: Justification for including the data element.

Note: "Not Reported" has not been listed as an attribute. However,

"Not Reported" should be generated by the computer system on

an analytic file. "Not Reported" signifies that no value was

reported for that data element, even though one may have been

expected. It differs from the value "Unknown," which is recorded by the police officer when he/she is unable to

ascertain the correct value for that data element.

Data Elements Collected at Scene

These data elements should be included on the State Police Accident Report (PAR) and collected at the scene of each crash.

Crash Data Elements

The crash level data elements describe the overall characteristics of the crash.

C1. Case Identifier

Definition: The unique identifier within a given year that identifies a given crash within a State.

Attribute:

• State Specific Identifier

Rationale: Used to document a specific crash. If this identifier is available at the scene, it can also

be recorded on the EMS record for linkage purposes. Enables subfiles to be created for analyses and linked back to the crash data file.

C2. Crash Classification

Definition: Subfield 1 of this element is used to identify ownership of the land where the crash occurred. Subfield 2 of this element is used to identify the characteristics of the crash with respect to its location on or off a trafficway. Refer to Appendix E Diagram of the Trafficway.

NOTE:

It is anticipated that reporting of crashes would be done within the guidelines set by State statute as well as the policies of the local jurisdiction. Definitions for the Crash Classification attributes are provided because this is a new data element that includes some terminology not previously used in the MMUCC Guideline.

Attributes: Subfield 1:

- Public Property: is used for any crash that occurs and is entirely contained within a location that is owned by the public. Also use this attribute for crashes that originate on a location that is owned by the public where a harmful event occurs on private property. For example, a vehicle that departs the roadway and impacts a tree in a citizen's front yard should be classified as "public property."
- Private Property: is used for a crash that occurs and is entirely contained within a location that is not owned by the public. Do not use this selection for crashes that originate on private property where a harmful event occurs on public property. That circumstance should be classified as "public property." For example, a crash where a driver loses control of their vehicle backing from their private driveway and impacts a vehicle on the roadway should be classified as "public property."

Subfield 2:

- **Trafficway, On Road:** is used for motor vehicle traffic crashes where the unstabilized situation originates on the roadway or shoulder or at least one harmful event occurs on the roadway or shoulder. Example 1: A motor vehicle driving on a roadway runs off the road and crashes into a tree. Example 2: A motor vehicle driving on a roadway crosses the centerline and crashes into another motor vehicle. Example 3: A motor vehicle backs out of a private driveway, into the trafficway, and crashes into another motor vehicle on the roadway.
- **Trafficway, Not on Road:** is used for motor vehicle traffic crashes where the unstabilized situation does not originate on the roadway or shoulder and no harmful events occur on the roadway or shoulder. Example 1: A motor vehicle is purposely driving entirely on the roadside (within the trafficway), runs off the roadside and crashes into a tree. Example 2: A motor vehicle is purposely driving entirely in the median and crashes into a traffic sign.
- Non-trafficway: is used for motor vehicle crashes where both of these conditions apply: (1) the unstabilized situation originates outside the boundaries of the trafficway and (2) no harmful event occurs within the boundaries of the trafficway. Example 1: A motor vehicle is driving in a parking aisle (outside the trafficway) and crashes into a parked motor vehicle. Example 2: A motor vehicle is driving on a dirt

trail (not a recognized trafficway), and overturns.

The information this data element provides is used to classify the crash as being a Rationale:

motor vehicle traffic crash or not based on the location where it occurred. Collecting

this data on the crash report allows research and resources to be targeted and countermeasures to be evaluated based on the characteristics of the crash.

C3. Crash Date and Time

Definition: The date (year, month, and day) and time (00:00-23:59) at which the crash occurred.

Attribute:

Date and Time (YYYYMMDDHHMM)

Absence of year should result in an edit check. In rare situations MMDDHHMM can be unknown. Midnight is designated as 00:00 and is considered the start of a new day.

Rationale: Important for management/administration, evaluation, and linkage.

C4. Crash County

Definition: The county or equivalent entity in which the crash physically occurred.

Attribute:

Name of the County

Record the county or equivalent entity in which the crash occurred. If codes are used instead of name, use the GSA Geographic Locator Codes (GLC) that can be found at: www.gsa.gov. See Appendix D. If State-assigned codes are used, they should be convertible to the GSA/ FIPS format.

Rationale: Important for analyses of county area programs such as "Safe Communities." Critical for linkage of the crash file to other State data files (EMS, hospital, roadway, etc.). Important for intrastate comparisons.

C5. Crash City/Place (political jurisdiction)

Definition: The city/place (political jurisdiction) in which the crash occurred.

Attribute:

Name of the Political Jurisdiction.

Record the name identifying the city/place in which the crash occurred. If codes are used instead of names, use the GSA Geographic Locator Codes (GLC) that can be found at www.gsa.gov. See Appendix D. If State-assigned codes are used, they should be convertible to the GSA/FIPS format.

Rationale: Important for analyses of local area programs such as "Safe Communities." Critical for linkage of the crash file to other state data files (EMS, hospital, roadway, etc.).

C6. Crash Location

Definition: The exact location on the roadway to document where the first harmful event of the crash occurred.

Attributes:

Latitude/Longitude Coordinates

The optimum definition of Crash Location is a route name and GPS (global positioning system)/GIS (geographic information system), if a highway agency has a linear referencing system that can relate geographic coordinates to specific locations in road inventory, traffic, driver, and other files. The location information in a crash file must have the capability to be linked to location information in these other important files required to study site-specific safety issues. GPS/GIS provide the latitude/longitude coordinates indicating where the crash occurred.

Linear Referencing System (LRS)

An LRS can create complex overlays of multiple events or occurrences along a route to support corridor planning, pavement rehabilitation, or other complex analysis. An LRS permits users to share information maintained by different data providers across different data layers. An LRS is not created by the geographic information system (GIS), but is actually replicated to model what is in the field. All linear data (traffic volumes, pavement types, speed limit zones, etc.) and point data (crashes, signs, etc.) collection efforts need only specify the location or endpoint locations in terms of the LRS components.

Link Node System (not recommended)

Note: States with no system or a link node system should plan to develop or upgrade to a linear referencing system or one that documents latitude/longitude coordinates.

Rationale: Critical for problem identification, prevention programs, engineering evaluations, mapping, and linkage purposes.

C7. First Harmful Event

Definition: The first injury or damage-producing event that characterizes the crash type.

Attributes:

- Non-Collision:
 - Overturn/Rollover
 - Fire/Explosion
 - Immersion, Full or Partial
 - Jackknife
 - Cargo/Equipment Loss or Shift
 - Fell/Jumped From Motor Vehicle
 - Thrown or Falling Object
 - Other Non-Collision
- Collision With Person, Motor Vehicle, or Non-Fixed Object:
 - Pedestrian
 - Pedalcycle
 - Other Non-motorist
 - Railway Vehicle (train, engine)
 - Animal (live)
 - Motor Vehicle in Transport
 - Parked Motor Vehicle
 - Struck by Falling, Shifting Cargo or Anything Set in Motion by Motor Vehicle
 - Work Zone / Maintenance Equipment
 - Other Non-Fixed Object
- Collision With Fixed Object:
 - Impact Attenuator/Crash Cushion
 - Bridge Overhead Structure
 - Bridge Pier or Support
 - Bridge Rail
 - Cable Barrier
 - Culvert
 - Curb
 - Ditch

- **Embankment**
- **Guardrail Face**
- Guardrail End
- Concrete Traffic Barrier
- Other Traffic Barrier
- Tree (standing)
- Utility Pole/Light Support
- Traffic Sign Support
- **Traffic Signal Support**
- Fence
- Mailbox
- Other Post, Pole or Support
- Other Fixed Object (wall, building, tunnel, etc.)
- Unknown

Rationale: Needed for uniformity in reported motor vehicle crash statistics, understanding crash causation, and identifying possible crash avoidance countermeasures. For analytic purposes it may be desirable to collect and use information about subsequent events, some of which may be harmful. See Sequence of Events (V20).

C8. Location of First Harmful Event Relative to the Trafficway

Definition: The location of the first harmful event as it relates to its position within or outside the trafficway. See Appendix E for a diagram of the trafficway.

Attributes:

- On Roadway
- Shoulder
- Median
- Roadside
- Gore
- Separator
- In Parking Lane or Zone
- Off Roadway, Location Unknown
- Outside Right-of-Way (trafficway)
- Unknown

Rationale: Important to identify highway geometric deficiencies.

C9. Manner of Crash/Collision Impact

Definition: The identification of the manner in which two motor vehicles in transport initially came together without regard to the direction of force. This data element refers only to crashes where the first harmful event involves a collision between two motor vehicles in transport. See Appendix F for a diagram of the manner of collision.

Attributes:

- Front to Rear
- Front to Front
- Angle
- Sideswipe, Same Direction
- Sideswipe, Opposite Direction
- Rear to Side
- Rear to Rear
- Other
- Unknown

Rationale: Important for evaluation of occupant injuries and structural defects. This data element can be used in conjunction with Motor Vehicle Maneuver/Action (V18) to describe the crash.

C10. Source of Information

Definition: Affiliation of the person completing the crash report.

Attributes:

- Source of Information:
 - Law Enforcement Agency Identifier
 - Motorist

Rationale: Important for quality control and identification purposes. The law enforcement reporting agency identifier is critical to report SAFETYNET crashes.

C11. Weather Conditions

Definition: The prevailing atmospheric conditions that existed at the time of the crash.

Attributes: Subfield 1:

- Weather Condition 1
 - Clear
 - Cloudy

- Fog, Smog, Smoke
- Rain
- Sleet or Hail
- Freezing Rain or Freezing Drizzle
- Snow
- Blowing Snow
- Severe Crosswinds
- Blowing Sand, Soil, Dirt
- Other
- Unknown

Subfield 2:

Weather Condition 2

See attributes in Subfield 1

Rationale: Important for management/administration and evaluation. Critical for prevention programs and engineering evaluations.

C12. Light Condition

Definition: The type/level of light that existed at the time of the motor vehicle crash.

Attributes:

- Daylight
- Dawn
- Dusk
- Dark-Lighted
- Dark-Not Lighted
- Dark-Unknown Lighting
- Other
- Unknown

Rationale: Important for management/administration and evaluation. Critical for prevention programs and engineering evaluations.

C13. Roadway Surface Condition

Definition: The roadway surface condition at the time and place of a crash.

Attributes:

- Dry
- Wet
- Snow
- Slush
- Ice/Frost
- Water (standing, moving)
- Sand
- Mud, Dirt, Gravel
- Oil
- Other
- Unknown

Rationale: Important to identify and correct high wet-surface crash locations and provide information for setting coefficient of pavement friction standards. Critical for prevention programs and engineering evaluations.

C14. Contributing Circumstances, Environment

Definition: Apparent environmental conditions which may have contributed to the crash.

Attributes: Subfield 1:

- **Environmental Circumstances 1**
 - None
 - Weather Conditions
 - Visual Obstruction(s)
 - Glare
 - Animal(s) in Roadway
 - Other
 - Unknown

Subfield 2:

Environmental Circumstances 2 See attributes for Subfield 1

Subfield 3:

Environmental Circumstances 3
 See attributes for Subfield 1

Rationale: Important to determine existence of unusual conditions that could be useful in

determining the need for additional traffic control devices or geometric improvements. (Pedestrians and pedalcyclists are covered in traffic units.)

C15. Contributing Circumstances, Road

Definition: Apparent condition of the road which may have contributed to the crash.

Attributes: Subfield 1:

Road Circumstances 1

- None
- Backup Due to Prior Crash
- Backup Due to Prior Non-Recurring Incident
- Backup Due to Regular Congestion
- Toll Booth/Plaza Related
- Road Surface Condition (wet, icy, snow, slush, etc.)
- Debris
- Rut, Holes, Bumps
- Work Zone (construction/maintenance/utility)
- Worn, Travel-Polished Surface
- Obstruction in Roadway
- Traffic Control Device Inoperative, Missing, or Obscured
- Shoulders (none, low, soft, high)
- Non-Highway Work
- Other
- Unknown

Subfield 2:

Road Circumstances 2
 See attributes in Subfield 1

Subfield 3:

Road Circumstances 3
 See attributes in Subfield 1

Rationale: Important to determine highway maintenance and possible engineering needs.

C16. Relation to Junction

Definition: The coding of this data element is based on the location of the first harmful event of the crash. It identifies the crash's location with respect to presence in a junction or proximity to components typically in junction or interchange areas. See Appendices G and H.

Attributes: **Subfield 1:**

- Within Interchange Area
 - No
 - Yes
 - Unknown

Subfield 2:

- Specific location
 - Non-Junction
 - Intersection
 - Intersection-Related
 - Entrance/Exit Ramp
 - Entrance/Exit Ramp-Related
 - Railway Grade Crossing
 - Crossover-Related
 - **Driveway Access**
 - **Driveway Access-Related**
 - Shared-Use Path or Trail
 - Acceleration/Deceleration Lane
 - Through Roadway
 - Other Location Not Listed Above Within an Interchange Area (median, shoulder and roadside)
 - Unknown

Rationale: Important for site-specific safety studies to identify locations with actual or potential problems.

C17. Type of Intersection

Definition: An intersection consists of two or more roadways that intersect at the same level. See Appendix H for a diagram of the intersection.

Attributes:

- Not an Intersection
- Four-Way Intersection
- T-Intersection
- Y-Intersection
- L-Intersection
- Traffic Circle
- Roundabout
- Five-Point, or More

Rationale: Important for site-specific safety studies to identify actual or potential safety problem locations.

C18. School Bus-Related

Definition: Indicates whether a school bus or motor vehicle functioning as a school bus for a school-related purpose is involved in the crash. The "school bus," with or without a passenger on board, must be directly involved as a contact motor vehicle or indirectly involved as a non-contact motor vehicle (children struck when boarding or alighting from the school bus, two vehicles colliding as the result of the stopped school bus, etc.).

Attributes:

- No
- Yes, School Bus Directly Involved
- Yes, School Bus Indirectly Involved

Rationale: Important in determining where and how school children are at the greatest risk of injury when being transported by a school bus and the extent to which school bus operations affect overall traffic safety.

C19. Work Zone-Related (Construction/Maintenance/Utility)

Definition: A crash that occurs in or related to a construction, maintenance, or utility work zone, whether or not workers were actually present at the time of the crash. "Work zone-related" crashes may also include those involving motor vehicles slowed or stopped because of the work zone, even if the first harmful event occurred before the first warning sign. See Appendix I for a diagram of the work zone area.

Attributes: Subfield 1:

- Was the crash in a construction, maintenance, or utility work zone or was it related to activity within a work zone?
 - Yes (complete Subfields 2-5)
 - No
 - Unknown

Subfield 2:

- Location of the Crash:
 - Before the First Work Zone Warning Sign
 - Advance Warning Area
 - Transition Area
 - **Activity Area**
 - Termination Area

Subfield 3:

- Type of Work Zone:
 - Lane Closure
 - Lane Shift/Crossover
 - Work on Shoulder or Median
 - Intermittent or Moving Work
 - Other

Subfield 4:

- Workers Present:
 - No
 - Yes
 - Unknown

Subfield 5:

- Law Enforcement Present:
 - No
 - Officer Present
 - Law Enforcement Vehicle Only Present

Rationale: Important to assess the impact on traffic safety of various types of on-highway work activity, to evaluate Traffic Control Plans used at work zones, and to make adjustments to Traffic Control Plans for the safety of workers and the traveling public. This data element needs to be collected at the scene because work zones are temporary or

moving operations that are not recorded in permanent road inventory files.

Vehicle Data Elements

The motor vehicle data elements describe the characteristics, events, and consequences of the motor vehicle(s) involved in the crash.

V1. Motor Vehicle Identification Number (VIN)

Definition: A unique combination of alphanumeric characters assigned to a specific motor vehicle that is designated by the manufacturer.

Attribute:

Manufacturer assigned number (permanently affixed to the motor vehicle)

Rationale: Important to identify specific motor vehicle design characteristics and occupant protection systems for effectiveness evaluations.

V2. Motor Vehicle Unit Type and Number

Definition: Motor vehicle unit type and number assigned to uniquely identify each motor vehicle

involved in the crash. This number is not assigned to pedestrians or bicyclists. (See

Non-Motorist Number (P22).)

Attributes: Subfield 1:

Type:

- Motor Vehicle in Transport
- Parked Motor Vehicle
- Working Vehicle/Equipment

Subfield 2:

- Number
 - Sequential number

Rationale: Uniquely identifies each motor vehicle unit involved in the crash. Permits occupants to be assigned to the appropriate motor vehicle.

V3. Motor Vehicle Registration State and Year

Definition: The State, commonwealth, territory, Indian nation, U.S. Government, foreign country, etc., issuing the registration plate and the year of registration as indicated on the

registration plate displayed on the motor vehicle. For foreign countries, MMUCC requires only the name of the country. Border States may want to collect the name of

individual Canadian Provinces or Mexican states. Refer to Appendix D.

Attributes:

State Identifier

State, foreign country, U.S. government, Indian Nation, etc.

Year of Motor Vehicle Registration (YYYY)

Rationale: This element is critical in providing linkage between the crash and motor vehicle

registration files to access the motor vehicle identification number.

V4. Motor Vehicle License Plate Number

Definition: The alphanumeric identifier or other characters, exactly as displayed, on the

registration plate or tag affixed to the motor vehicle. For combination trucks, motor

vehicle plate number is obtained from the power unit or tractor.

Attribute:

Alphanumeric Identifier

Assigned by the State, foreign country, U.S. Government, or Indian Nation.

Rationale: Critical for linkage between the crash and motor vehicle registration files.

V5. Motor Vehicle Make

Definition: The distinctive (coded) name applied to a group of motor vehicles by a manufacturer.

Attribute:

Name

Assigned by motor vehicle manufacturer.

Rationale: Important for use in identifying motor vehicle make, for evaluation, research and crash

comparison purposes.

V6. Motor Vehicle Model Year

Definition: The year which is assigned to a motor vehicle by the manufacturer.

Attribute:

Model Year

YYYY as assigned by motor vehicle manufacturer (obtain from the vehicle registration).

(obtain from the vehicle registration).

Rationale: Important for use in identifying motor vehicle model year for evaluation, research, and

crash comparison purposes.

V7. Motor Vehicle Model

Definition: The manufacturer-assigned code denoting a family of motor vehicles (within a make)

that have a degree of similarity in construction, such as body, chassis, etc.

Attribute:

Code for model

Assigned by motor vehicle manufacturer (obtain from the vehicle registration).

Rationale: Important for use in identifying the motor vehicle model for evaluation, research, and

crash comparison purposes.

V8. Motor Vehicle Body Type Category

Definition: The category indicating the general configuration or shape of a motor vehicle distinguished by characteristics such as number of doors, rows of seats, windows, or

roof line. Personal conveyances – such as skateboards, motorized toy cars, and

wheelchairs are not considered motor vehicles.

Attributes:

- Passenger Car
- (Sport) Utility Vehicle
- Passenger Van
- Cargo Van (10,000 lbs GVWR or less)
- Pickup
- Motor Home
- School Bus
- Transit Bus
- Motorcoach
- Other Bus
- Motorcycle
- Moped
- Low Speed Vehicle
- Golf Cart
- All Terrain Vehicle (ATV)
- Snowmobile
- Other Light Trucks (10,000 lbs GVWR or less)
- Medium/Heavy Trucks (more than 10,000 lbs GVWR)

Other

Rationale: Important to identify the specific type of motor vehicle involved in the crash for

evaluation and comparison purposes.

V9. Total Occupants in Motor Vehicle

Definition: The total number of injured and uninjured occupants in this motor vehicle involved in the crash, including persons in or on the motor vehicle at the time of the crash.

Attribute:

Total number of injured and uninjured occupants including the driver.

Rationale: Important for the officer at the scene to indicate how many people (injured and uninjured) are involved for reporting purposes. Useful for evaluating the effectiveness of countermeasures that prevent or reduce injury and injury severity.

V10. Special Function of Motor Vehicle in Transport

Definition: The type of special function being served by this vehicle regardless of whether the function is marked on the vehicle.

Attributes:

- No Special Function
- Taxi
- Vehicle Used as School Bus
- Vehicle Used as Other Bus
- Military
- **Police**
- **Ambulance**
- Fire Truck
- Non-Transport Emergency Services Vehicle
- Incident Response
- Unknown

Rationale: Important to evaluate the outcome of vehicles used for special uses that are involved in crashes.

V11. Emergency Motor Vehicle Use

Definition: Indicates operation of any motor vehicle that is legally authorized by a government authority to respond to emergencies with or without the use of emergency warning equipment, such as a police vehicle, fire truck, or ambulance while actually engaged in such response.

Attributes:

- Not applicable
- Non-Emergency, Non-Transport
- Non-Emergency Transport
- Emergency Operation, Emergency Warning Equipment Not in Use
- Emergency Operation, Emergency Warning Equipment in Use
- Unknown

Rationale: Driver behavior related to emergency vehicle response is an emerging national issue. This is true for both operators of emergency vehicles and operators of vehicles in the vicinity of an emergency vehicle engaged in a response. It is the intent of this element to gather information that will guide development of training or other countermeasures to reduce the number of crashes involving emergency vehicle response.

V12. Motor Vehicle Posted/Statutory Speed Limit

Definition: The posted/statutory speed limit for the motor vehicle at the time of the crash. The authorization may be indicated by the posted speed limit, blinking sign at construction zones, etc.

Attributes:

- Posted/Statutory Value (miles per hour)
- Not Applicable
- Unknown

Rationale: Important for evaluation purposes (even though the speed of the motor vehicle at the time of the crash may differ significantly from the authorized speed limit).

V13. Direction of Travel Before Crash

Definition: The direction of a motor vehicle's travel on the roadway before the crash. Notice that this is not a compass direction, but a direction consistent with the designated direction of the road. For example, the direction of a State-designated North-South highway must be either northbound or southbound even though a motor vehicle may have been traveling due east as a result of a short segment of the highway having an east-west orientation.

Attributes:

- Northbound
- Southbound
- Eastbound
- Westbound
- Not on Roadway
- Unknown

Rationale: Important to indicate direction the motor vehicle was traveling before the crash for evaluation purposes.

V14. Trafficway Description

Definition: Indication of whether or not the trafficway for this vehicle is divided and whether it serves one-way or two-way traffic. A divided trafficway is one on which roadways for travel in opposite directions are physically separated by a median. See Appendix E for diagram of the trafficway.

Attributes:

- Two-Way, Not Divided
- Two-Way, Not Divided, With a Continuous Left Turn Lane
- Two-Way, Divided, Unprotected (Painted >4 Feet) Median
- Two-Way, Divided, Positive Median Barrier
- One-Way Trafficway
- Unknown

Rationale: Used in classifying crashes as well as identifying the environment of a particular crash. Note that the data must be in a road inventory file or collected by the reporting officer at the scene. It is not readily derived from other road data such as classification or route. Important to guide future trafficway design and traffic control.

V15. Total Lanes in Roadway

Definition: Total number of lanes in the roadway on which this motor vehicle was traveling.

Attributes:

- For undivided highways:
 - Enter the total through lanes in both directions, excluding designated turn lanes.
- For divided highways:
 - Enter the total through lanes for the roadway on which the motor vehicle under consideration was traveling. See Appendix E for diagram of the trafficway.

Rationale: Used in studying roadway safety issues as well as identifying the environment of a

particular crash.

V16. Roadway Alignment and Grade

Definition: The geometric or layout and inclination characteristics of the roadway in the direction

of travel for this vehicle.

Attributes: Subfield 1:

Horizontal Alignment:

- Straight
- Curve Left
- Curve Right

Subfield 2:

- Grade:
 - Level
 - Hillcrest
 - Uphill
 - Downhill
 - Sag (bottom)

Rationale: Important to document the horizontal alignment and grade of the roadway as it relates to this specific vehicle involved in the crash for the purpose of evaluating vehicles that run-off-road, rollover, or are runaways.

V17. Traffic Control Device Type

Definition: The type of traffic control device (TCD) applicable to this motor vehicle at the crash

location.

Attributes: Subfield 1:

- Type TCD:
 - No Controls
 - Person (including flagger, law enforcement, crossing guard, etc.)
 - Traffic Control Signal
 - Flashing Traffic Control Signal
 - School Zone Sign/Device
 - Stop Sign
 - Yield Sign

- Warning Sign
- **Railway Crossing Device**
- Other
- Unknown

Subfield 2:

- Inoperative/Missing?
 - Yes
 - No
 - Unknown

Rationale: This element needs to be collected at the scene because the presence of specific devices is better verified at the time of the crash. It is also important for ascertaining the relationship between the use of various traffic control devices (TCD) and crashes and identifying the need for upgraded TCDs at specific crash locations.

V18. Motor Vehicle Maneuver/Action

Definition: The controlled maneuver for this motor vehicle prior to the beginning of the sequence of events.

Attributes:

- Movements Essentially Straight Ahead
- Negotiating a Curve
- **Backing**
- **Changing Lanes**
- Overtaking/Passing
- **Turning Right**
- Turning Left
- Making U-Turn
- **Leaving Traffic Lane**
- **Entering Traffic Lane**
- Slowing
- Parked
- Stopped in Traffic
- Other
- Unknown

Rationale: Important for crash evaluation, particularly when combined with sequence of events.

V19. Vehicle Damage

Definition: Subfield 1 of this element is intended to collect the approximate contact point on this vehicle associated with this vehicle's initial harmful event. If the initial harmful event does not involve a collision, then code "Non-Collision" (refer to glossary). Subfield 2 identifies all areas damaged on the vehicle as a result of this crash. Subfield 3 identifies the extent to which the damage affects the vehicle's operability rather than the cost to repair.

Attributes: Subfield 1:

- Initial Contact Point on Vehicle:
 - Non-Collision
 - 12-point Clock Diagram (Appendix J)
 - Top
 - Undercarriage
 - Cargo loss
 - Unknown

Subfield 2:

- Damaged Areas:
 - 12-point Clock Diagram (Appendix J)
 - Top
 - Undercarriage
 - All Areas
 - No Damage
 - Unknown

Subfield 3:

- **Extent of Damage**
 - No Damage
 - Minor Damage
 - **Functional Damage**
 - **Disabling Damage**
 - Unknown

Rationale: Important for use in evaluating injury severity in relation to motor vehicle impact and crash severity.

V20. Sequence of Events

Definition: The events in sequence related to this motor vehicle, including both non-collision as

well as collision events. For examples, refer to Appendix L.

Attributes: Subfield 1:

- First Event
- Non-Collision:
 - Overturn/Rollover
 - Fire/Explosion
 - Immersion, Full or Partial
 - Jackknife
 - Cargo/Equipment Loss or Shift
 - Equipment Failure (blown tire, brake failure, etc.)
 - Separation of Units
 - Ran Off Roadway Right
 - Ran Off Roadway Left
 - Cross Median
 - Cross Centerline
 - Downhill Runaway
 - Fell/Jumped From Motor Vehicle
 - Reentering Roadway
 - Thrown or Falling Object
 - Other Non-Collision
- Collision With Person, Motor Vehicle, or Non-Fixed Object:
 - Pedestrian
 - Pedalcycle
 - Other Non-motorist
 - Railway Vehicle (train, engine)
 - Animal (live)
 - Motor Vehicle In Transport
 - Parked Motor Vehicle
 - Struck By Falling, Shifting Cargo or Anything Set in Motion By Motor Vehicle
 - Work Zone/Maintenance Equipment

- Other Non-Fixed Object
- Collision With Fixed Object:
 - Impact Attenuator/Crash Cushion
 - Bridge Overhead Structure
 - Bridge Pier or Support
 - Bridge Rail
 - Cable Barrier
 - Culvert
 - Curb
 - Ditch
 - Embankment
 - Guardrail Face
 - Guardrail End
 - Concrete Traffic Barrier
 - Other Traffic Barrier
 - Tree (standing)
 - Utility Pole/Light Support
 - Traffic Sign Support
 - Traffic Signal Support
 - Other Post, Pole, or Support
 - Fence
 - Mailbox
 - Other Fixed Object (wall, building, tunnel, etc.)
 - Unknown

Subfield 2:

Second Event

See attributes in Subfield 1

Subfield 3:

Third Event

See attributes in Subfield 1

Subfield 4:

Fourth Event

See attributes in Subfield 1

Rationale: Important for use in conjunction with most harmful event and motor vehicle maneuver to generate complete information about the crash.

V21. Most Harmful Event for this Motor Vehicle

Definition: Event that resulted in the most severe injury or, if no injury, the greatest property damage involving this motor vehicle.

Attributes:

- Non-Collision:
 - Overturn/Rollover
 - Fire/Explosion
 - Immersion, full or partial
 - Jackknife
 - Cargo/Equipment Loss or Shift
 - Fell/Jumped From Motor Vehicle
 - Thrown or Falling Object
 - Other Non-Collision
- Collision With Person, Motor Vehicle, or Non-Fixed Object:
 - Pedestrian
 - Pedalcycle
 - Other Non-motorist
 - Railway Vehicle (train, engine)
 - Animal (live)
 - Motor Vehicle in Transport
 - Parked Motor Vehicle
 - Struck by Falling, Shifting Cargo or Anything Set in Motion by Motor Vehicle
 - Work Zone / Maintenance Equipment
 - Other Non-Fixed Object
- Collision With Fixed Object:
 - Impact Attenuator/Crash Cushion
 - Bridge Overhead Structure
 - Bridge Pier or Support
 - Bridge Rail
 - Cable Barrier

- Culvert
- Curb
- Ditch
- **Embankment**
- **Guardrail Face**
- Guardrail End
- **Concrete Traffic Barrier**
- Other Traffic Barrier
- Tree (standing)
- Utility Pole/Light Support
- Traffic Sign Support
- **Traffic Signal Support**
- Other Post, Pole, or Support
- Fence
- Mailbox
- Other Fixed Object (wall, building, tunnel, etc.)
- Unknown
- Unknown

Rationale: Important for use in conjunction with the **Sequence of Events (V20)** to generate complete information about the crash.

V22. Bus Use

Definition: This element describes the common type of bus service this vehicle was being used as at the time of the crash. Buses are any motor vehicle with seats to transport nine (9) or more people, including the driver's seat. This element does not include vans which are owned and operated for personal use. Refer to the Glossary for attribute definitions.

Attributes:

- Not a Bus
- School
- Transit/Commuter
- Intercity
- Charter/Tour
- Shuttle

Rationale: This data element provides additional information to evaluate the outcome of motor vehicles used as buses that are involved in crashes.

V23. Hit and Run

Definition: Refers to cases where the vehicle or the driver of the vehicle in transport is a contact vehicle in the crash and departs the scene without stopping to render aid or report the

crash.

Attributes:

No, Did Not Leave Scene

• Yes, Driver or Car and Driver Left Scene

Rationale: Important for uniformity, quality control and identification purposes in reported motor vehicle crash statistics.

V24. Towed Due to Disabling Damage

Definition: Disabling damage implies damage to the motor vehicle that is sufficient to require the

motor vehicle to be towed or carried from the scene. **Towed Due to Disabling Damage** identifies if a vehicle involved in a crash is removed from the scene due to damage incurred. Towing assistance without removal of the vehicle from the scene, such as pulling a vehicle out of a ditch, is not considered to be "towed" for the purposes of this

element.

Attributes:

- Towed Due to Disabling Damage
- Towed, But Not Due to Disabling Damage
- Not Towed

Rationale: Towed Due to Disabling Damage is important for identifying non-injury, "tow-away"

crashes due to damage sustained in the crash. This information is vital to Federal Motor Carrier Safety Administration in their selection criteria for truck and bus

crashes.

V25. Contributing Circumstances, Motor Vehicle

Definition: Pre-existing motor vehicle defects or maintenance conditions that may have

contributed to the crash.

Attributes:

None

Subfield 1:

- Motor Vehicle Circumstance 1:
 - Brakes

- **Exhaust System**
- Body, Doors
- Steering
- **Power Train**
- Suspension
- Tires
- Wheels
- Lights (head, signal, tail)
- Windows/Windshield
- Mirrors
- Wipers
- Truck Coupling / Trailer Hitch / Safety Chains
- Other
- Unknown

Subfield 2:

Motor Vehicle Circumstance 2 See attributes in Subfield 1

Rationale: Important for determining the significance of pre-existing problems, including equipment and operation, in motor vehicles involved in crashes that could be useful in determining the need for improvements in manufacturing and consumer alerts.

V26. Motor Carrier Identification**

Definition: The identification number, name and address of an individual, partnership or

corporation responsible for the transportation of persons or property as indicated on

the shipping manifest.

Attributes: Subfield 1:

• US DOT Number (7 digits, right justified)

Subfield 2:

• If no US DOT Number, State Issued Identification Number and State name

Subfield 3:

Name

Subfield 4:

Street Address

- Street or P.O. Box
- City
- State (two-letter code)
- Zip Code
- Country

Subfield 5:

- Commercial/Non-Commercial
 - Interstate Carrier
 - Intrastate Carrier
 - Not in Commerce/Government
 - Not in Commerce/Other Truck

Rationale: (**Required by the Federal Motor Carrier Safety Administration CFR 350.201.) The Federal Motor Carrier Safety Administration (FMCSA) has the authority to fine and sanction unsafe interstate (and some intrastate) truck and bus companies. A key way to identify potentially unsafe motor carriers is to collect crash data by the identification number, name, and address of the company. The street address allows FMCSA to visit carriers to conduct review of compliance with Federal Motor Carrier Safety Regulations and provides a crosscheck for the correct identity of the carrier. The identification number (found on the power unit, and assigned by the U.S. DOT or by a State) is a key element for carrier identification in the FMCSA databases for crashes and other carrier information. This data element is collected at the scene to meet FMCSA 90 day reporting requirements.

V27. Gross Vehicle Weight Rating / Gross Combination Weight Rating**

Definition: The Gross Vehicle Weight Rating (GVWR) is the amount recommended by the manufacturer as the upper limit to the operational weight for a motor vehicle and any cargo (human or other) to be carried. The Gross Combination Weight Rating (GCWR) is the sum of all GVWRs for each unit in a combination unit motor vehicle. Thus for single-unit trucks there is no difference between the GVWR and the GCWR. For combination trucks (truck tractors pulling a single semi-trailer, truck tractors pulling double or triple trailers, trucks pulling trailers, and trucks pulling other motor vehicles) the GCWR is the total of the GVWRs of all units in the combination.

Attributes:

- Not Applicable
- 10,000 lbs or less
- 10,001-26,000 lbs
- More than 26,000 lbs

Rationale: (**Required by the Federal Motor Carrier Safety Administration CFR 350.201.) The

FMCSA imposes certain regulations on all single or combination-unit trucks that have a Gross Combination Weight Rating (GCWR) of more than 10,000 lbs. Additional regulations are imposed on all motor vehicles with GCWRs of more than 26,000 lbs. This data element is collected at the scene because FMCSA requires reporting within 90 days.

V28. Vehicle Configuration**

Definition: Indicates the general configuration of this motor vehicle. (Refer to Appendix K for a chart displaying types of truck configurations.)

Attributes:

- Vehicle 10,000 pounds or less placarded for hazardous materials
- Single-Unit Truck (2-axle and GVWR more than 10,000 lbs)
- Single-Unit Truck (3 or more axles)
- Truck Pulling Trailer(s)
- Truck Tractor (bobtail)
- Truck Tractor/Semi-Trailer
- Truck Tractor/Double
- Truck Tractor/Triple
- Truck More Than 10,000 lbs., Cannot Classify
- Bus/Large Van (seats for 9-15 occupants, including driver)
- Bus (seats for more than 15 occupants, including driver)
- Unknown

Rationale:

(**Required by the Federal Motor Carrier Safety Administration CFR 350.201.) This data element provides information about the general configuration of the motor vehicle that is important to evaluate the types of motor vehicles that have the most crashes and the effectiveness of various safety countermeasures. This data element is collected at the scene because FMCSA requires reporting within 90 days.

V29. Cargo Body Type**

Definition: The type of body for buses and trucks more than 10,000 lbs GVWR. (Refer to Appendix K for chart displaying types of cargo body types.)

Attributes:

- No Cargo Body (bobtail, light motor vehicle with hazardous materials [HM] placard, etc.)
- Bus
- Van/Enclosed Box

- Grain/chips/gravel
- Pole-Trailer
- Cargo Tank
- Log
- **Intermodal Container Chassis**
- Vehicle Towing Another Vehicle
- Flatbed
- Dump
- **Concrete Mixer**
- **Auto Transporter**
- Garbage/Refuse
- Other
- Not Applicable (motor vehicle 10,000 lbs or less not displaying HM placard)
- Unknown

Rationale: (**Required by the Federal Motor Carrier Safety Administration CFR 350.201.) This data element provides additional information about the motor vehicle, including all major cargo body types. The information it provides can be important in helping FMCSA make decisions on regulatory strategies for different types of motor vehicles. This data element is collected at the scene because FMCSA requires reporting within 90 days.

V30. Hazardous Materials (Cargo Only)**

Definition: Indication of whether or not the motor vehicle had a hazardous materials placard as required by Federal/State regulations, and whether or not hazardous materials were released. (Refer to Appendix K for chart displaying hazardous materials classes and reporting information.)

Attributes: Subfield 1:

- Did this motor vehicle display a hazardous materials (HM) placard?
 - Yes (go to Subfield 2)
 - No
 - Not Applicable

Subfield 2:

- If Subfield 1 answer is "Yes," record from the hazardous materials placard:
 - 1) 4-digit Hazardous Materials ID number or name taken from the middle of the diamond or from the rectangular box; and

2) 1-digit Class number from bottom of diamond

Subfield 3:

Release of hazardous materials from the package (cargo compartment):

Hazardous materials that were released from the package (cargo compartment) should be documented whether or not the motor vehicle displayed a placard.

- Yes
- No
- Not Applicable

Rationale: (**Required by the Federal Motor Carrier Safety Administration CFR 350.201.) FMCSA devotes special attention to motor carriers that transport hazardous materials (HM), including calculating risk assessments, determining response methods, imposing tighter regulations and conducting compliance reviews on a higher percentage of HM carriers. Getting good data on crashes involving trucks carrying HM and whether HM are spilled during the crashes helps FMCSA focus law enforcement efforts. This data element is collected at the scene because FMCSA requires reporting within 90 days.

Person Data Elements

The person data elements describe the characteristics, actions, and consequences to the persons involved in the crash.

Level 1: All Persons Involved

P1. Name of Person Involved

Definition: The full name of the individual involved in the crash.

Attributes:

Name

Rationale: This data element should be collected to facilitate linkage when names are available in the health and insurance files and to corroborate the driver license number of drivers. When possible, obtain this information from the driver license.

P2. Date of Birth

Definition: The year, month, and day of birth, (or age to be used only when date of birth cannot

be obtained), of the person involved in a crash.

Attributes: Subfield 1:

- Date of Birth
 - YYYYMMDD
 - Unknown

Subfield 2:

- Age
 - AAA

Rationale: Accurate reporting of date of birth is used to assess the effectiveness of occupant protection systems for specific age groups, and to identify the need for safety programs directed toward them. This element is also critical in providing linkage between the crash, EMS, and hospital records.

P3. Sex

Definition: The sex of the person involved in the crash.

Attributes:

- Male
- Female
- Unknown

Rationale: Necessary, for example, to evaluate the effect of sex of the person involved on occupant protection systems and motor vehicle design characteristics.

P4. Person Type

Definition: Type of person involved in a crash.

Attributes:

- Motorist
 - Driver
 - Passenger
- Non-Motorist (nonoccupant of vehicle in transport):
 - Pedestrian
 - Other Pedestrian (wheelchair, person in a building, skater, personal conveyance, etc.)
 - Bicyclist
 - Other Cyclist
 - Occupant of Motor Vehicle Not in Transport (parked, etc.)
 - Occupant of a Non-Motor Vehicle Transportation Device
 - Unknown Type of Non-Motorist
- Unknown

Rationale: Need to know person type for classification purposes to evaluate specific

countermeasure designed for specific people.

P5. Injury Status

Definition: The injury severity level for a person Involved in a crash. The determination of which

attribute to assign should be based on the latest information available at the time the

report is completed, except as described below for fatal Injuries.

NOTE: Attribute definitions are provided for Injury Status to emphasize that some attribute

names and definitions have changed from the 3rd Edition of MMUCC even though the "KABCO" acronym remains. Most notably, "Suspected Serious Injury" (A) has replaced

"Incapacitating Injury" and "Suspected Minor Injury" (B) has replaced

"Non-incapacitating Injury."

Attributes:

- Fatal Injury (K): A fatal injury is any injury that results in death within 30 days after
 the motor vehicle crash in which the injury occurred. If the person did not die at the
 scene but died within 30 days of the motor vehicle crash in which the injury
 occurred, the injury classification should be changed from the attribute previously
 assigned to the attribute "Fatal Injury."
- **Suspected Serious Injury (A):** A suspected serious injury is any injury other than fatal which results in one or more of the following:
 - ✓ Severe laceration resulting in exposure of underlying tissues/muscle/organs or resulting in significant loss of blood
 - ✓ Broken or distorted extremity (arm or leg)
 - ✓ Crush injuries
 - ✓ Suspected skull, chest or abdominal injury other than bruises or minor lacerations
 - ✓ Significant burns (second and third degree burns over 10% or more of the body)
 - ✓ Unconsciousness when taken from the crash scene
 - ✓ Paralysis
- Suspected Minor Injury (B): A minor injury is any injury that is evident at the scene
 of the crash, other than fatal or serious injuries. Examples include lump on the head,
 abrasions, bruises, minor lacerations (cuts on the skin surface with minimal bleeding
 and no exposure of deeper tissue/muscle).
- Possible Injury (C): A possible injury is any injury reported or claimed which is not a
 fatal, suspected serious or suspected minor injury. Examples include momentary
 loss of consciousness, claim of injury, limping, or complaint of pain or nausea.
 Possible injuries are those which are reported by the person or are indicated by
 his/her behavior, but no wounds or injuries are readily evident.
- **No Apparent Injury (O):** No apparent injury is a situation where there is no reason to believe that the person received any bodily harm from the motor vehicle crash. There is no physical evidence of injury and the person does not report any change in normal function.

Rationale: Necessary for injury outcome analysis and evaluation. This element is also critical in providing linkage between the crash, EMS, and hospital records.

Level 2: All Occupants

P6. Occupant's Motor Vehicle Unit Number

Definition: The unique number assigned for this crash to the motor vehicle in which this person

was an occupant. Persons ejected or who fall from a vehicle are still considered

occupants.

Attribute:

Number to indicate in which motor vehicle the occupant was located.

Rationale: Important to link occupants back to motor vehicles in which they were riding. Necessary, for example, to evaluate the effect motor vehicle type and specific

make/model have on occupant protection effectiveness and injury status.

P7. Seating Position

Definition: The location for this occupant in, on, or outside of the motor vehicle prior to the first

event in the sequence of events. Refer to Appendix N for diagram of common vehicle

types, to include ambulance seating/positioning.

Attributes: Subfield 1:

- Row:
 - Front
 - Second
 - Third
 - Fourth
 - Other Row (bus, 15 passenger van, etc.)
 - Unknown

Subfield 2:

- Seat:
 - Left (usually the motor vehicle or motorcycle driver except for postal vehicles and some foreign vehicles)
 - Middle
 - Right
 - Other
 - Unknown

Subfield 3:

- Other Location
 - Not Applicable
 - Sleeper Section of Cab (truck)
 - Other Enclosed Cargo Area
 - Unenclosed Cargo Area
 - Trailing Unit
 - Riding on Motor Vehicle Exterior (non-trailing unit)
 - Unknown

Rationale: Without known seating position for each person in the motor vehicle, it is not possible to fully evaluate, for example, the effect of occupant protection programs.

P8. Restraint Systems / Motorcycle Helmet Use

Definition: The restraint equipment in use by the occupant, or the helmet use by a motorcyclist,

at the time of the crash.

Attributes: Subfield 1:

- Restraint Systems
 - Not Applicable
 - None Used Motor Vehicle Occupant
 - Shoulder and Lap Belt Used
 - Shoulder Belt Only Used
 - Lap Belt Only Used
 - Restraint Used Type Unknown
 - Child Restraint System Forward Facing
 - Child Restraint System Rear Facing
 - Booster Seat
 - Child Restraint Type Unknown
 - Other
 - Unknown

Subfield 2:

- Motorcycle Helmet Use
 - DOT-Compliant Motorcycle Helmet
 - Helmet, Other Than DOT-Compliant Motorcycle Helmet

- Helmet, Unknown If DOT-Compliant
- No Helmet
- Unknown If Helmet Worn

Rationale: Proper classification of the use of available occupant restraint systems and helmet use is vital to evaluating the effectiveness of such equipment.

P9. Air Bag Deployed

Definition: Deployment status of an air bag relative to the position in the vehicle for this occupant. Refer to Appendix M for a diagram of air bag types.

Attributes:

- Not Applicable
- Not Deployed
- Deployed-Front
- Deployed-Side
- Deployed-Curtain
- Deployed-Other (knee, air belt, etc.)
- Deployed-Combination
- Deployment Unknown

Rationale: Necessary to evaluate the effectiveness of air bags and other occupant protection equipment, especially at a time when air bags are becoming standard equipment.

P10. Ejection

Definition: Occupant completely or partially thrown from the interior of the motor vehicle, excluding motorcycles, as a result of a crash.

Attributes:

- Not Ejected
- Ejected, Partially
- Ejected, Totally
- Not Applicable
- Unknown

Rationale: Occupant protection systems prevent or mitigate ejections to various degrees.

Analyses of the effectiveness of safety systems depend on information from this data element.

Level 3: All Drivers

P11. Driver License Jurisdiction

Definition: The geographic or political entity issuing a driver license. Includes the States of the United States (including the District of Columbia and outlying areas), Indian Nations, U.S. Government, Canadian Provinces, and Mexican States (including the Distrito Federal), as well as other jurisdictions.

Attributes:

- Not Applicable
- Not Licensed
- State
- Indian Nation
- U.S. Government
- Canadian Province
- Mexican State
- International License (other than Mexico, Canada)
- Unknown

Rationale:

Necessary to evaluate the effectiveness of various licensing laws. This element is also critical in providing linkage between the crash and driver license files at the State level.

P12. Driver License Number, Class, CDL and Endorsements**

Definition: A unique set of alphanumeric characters assigned by the authorizing agent issuing a driver license to the individual.

Attributes: Subfield 1:

• License Number – Alphanumeric identifier assigned by the authorizing jurisdiction (State, foreign country, U.S. government, Indian Nation, etc.).

Subfield 2:

Class

This indicates the type of driver's license issued by the State and the type of motor vehicle the driver is qualified to drive.

- None
- Not Applicable
- Class A

Any combination of vehicles with a gross combination weight rating (GCWR) of 26,001 pounds or more provided the GVWR of the vehicle(s) being towed is in excess of 10,000 pounds.

Class B

Any single vehicle with a GVWR of 26,001 or more pounds, or any such vehicle towing a vehicle not in excess of 10,000 pounds GVWR.

Class C

Any single vehicle, or combination of vehicles, that does not meet the definition of Class A or Class B, but is either designed to transport 16 or more passengers, including the driver, or is used in the transportation of materials found to be hazardous which require the motor vehicle to be placarded.

Regular Driver License Class

Any regular or standard driver license issued for the operation of automobiles and light trucks by States that separate these vehicles from Class "C". Other class designation codes such as "D", "R" and others may be used by States to indicate a regular driver license class.

Class M

Motorcycles, Mopeds, Motor-Driven Cycles

Subfield 3:

Commercial Driver License (CDL)

This indicates whether the driver license is a commercial driver license (CDL). Also, this information is important to separate the non-commercial licenses included by some States in Class C with the commercial licenses.

- No
- Yes

Subfield 4:

Endorsements

This indicates any endorsements to the driver license, both commercial and non-commercial.

- None/Not Applicable
- T Double/Triple Trailers
- P Passenger
- N Tank Vehicle
- H Hazardous Materials
- X Combination of Tank Vehicle and Hazardous Materials
- S School
- Other non-commercial license endorsements (e.g., motorcycle, etc.)

Rationale: This information is mandated by FMCSA for commercial drivers. This element is critical to providing linkage between the crash and driver license files at the State level.

P13. Speeding Related

Definition: Indication of whether the investigating officer suspects that the driver involved in the crash was speeding based on verbal or physical evidence and not on speculation alone.

Attributes:

- Racing
- Exceeded Speed Limit
- Too Fast for Conditions
- No
- Unknown

Rationale: Important for evaluating preventive programs and engineering assessments.

P14. Driver Actions at Time of Crash

Definition: The actions by the driver that may have contributed to the crash. This data element is

based on the judgment of the law enforcement officer investigating the crash and

need not match Violation Codes (P15).

Attributes: Subfield 1:

- Driver Action 1
 - No Contributing Action
 - Ran Off Roadway
 - Failed to Yield Right-of-Way
 - Ran Red Light
 - Ran Stop Sign
 - Disregarded Other Traffic Sign
 - Disregarded Other Road Markings
 - Improper Turn
 - Improper Backing
 - Improper Passing
 - Wrong Side or Wrong Way
 - Followed Too Closely
 - Failed to Keep in Proper Lane
 - Operated Motor Vehicle in Reckless or Aggressive Manner
 - Operated Motor Vehicle in Inattentive, Careless, Negligent, or Erratic Manner
 - Swerved or Avoided Due to Wind, Slippery Surface, Motor Vehicle, Object,

Non-Motorist in Roadway, etc.

- Over-Correcting/Over-Steering
- Other Contributing Action
- Unknown

Subfield 2:

Driver Action 2

See attributes in Subfield 1

Subfield 3:

Driver Action 3

See attributes in Subfield 1

Subfield 4:

Driver Action 4

See attributes in Subfield 1

Rationale: Important for evaluating the effect that dangerous driver behavior has on crashes.

P15. Violation Codes

Definition: All motor vehicle-related violations codes, if any, which apply to this driver.

Attributes: Subfield 1:

- Violation Code 1
 - No Violation
 - (Violation Code)
 - Unknown

Subfield 2:

Violation Code 2

See codes in Subfield 1

Rationale: Important for evaluation of safety laws and enforcement practices. This information is

not available from the driver license file.

P16. Driver Distracted By

Definition: Distractions which may have influenced the driver performance. The distractions can

be inside the motor vehicle (internal) or outside the motor vehicle (external).

Attributes:

- Not Distracted
- Manually Operating an Electronic Communication Device (texting, typing, dialing)

- Talking on Hands-Free Electronic Device
- Talking on Hand-Held Electronic Device
- Other Activity, Electronic Device
- Passenger
- Other Inside the Vehicle (eating, personal hygiene, etc.)
- Outside the Vehicle (includes unspecified external distractions)
- Unknown if Distracted

Rationale: Important to identify specific driver behavior during a crash and understand and mitigate the effects of distracting activities.

Level 4: All Drivers and Non-motorists

P17. Condition at Time of the Crash

Definition: Any relevant condition of the individual (motorist or non-motorist) that is directly

related to the crash.

Attributes: Subfield 1:

Condition 1

- Apparently Normal
- Physically Impaired
- Emotional (depressed, angry, disturbed, etc.)
- Ill (sick), Fainted
- Asleep or Fatigued
- Under the Influence of Medications/Drugs/Alcohol
- Other
- Unknown

Subfield 2:

- Condition 2:
 - Physically Impaired
 - Emotional (depressed, angry, disturbed, etc.)
 - Ill (sick), Fainted
 - Asleep or Fatigued
 - Under the Influence of Medications/Drugs/Alcohol
 - Other

Rationale: Important for evaluating the effect that fatigue, medications/alcohol/drugs, or other

conditions have on the crash.

P18. Law Enforcement Suspects Alcohol Use

Definition: Driver or non-motorist involved in the crash suspected by law enforcement to have

used alcohol.

Attributes:

No

Yes

Unknown

Rationale: Alcohol-related crashes remain a serious traffic safety problem. Identifying crashes in

which alcohol may have been involved will help evaluate the effectiveness of programs

to decrease the incidence of drunk driving or to identify problem areas.

P19. Alcohol Test

Definition: Indication of the presence of alcohol by test, type, and result.

Attributes: Subfield 1:

- Test Status:
 - Test Not Given
 - Test Refused
 - Test Given
 - Unknown if Tested

Subfield 2:

- Type of Test:
 - Blood
 - Breath
 - Urine
 - Other

Subfield 3:

- BAC Test Result:
 - Value
 - Pending
 - Unknown

Rationale: Alcohol remains the most prevalent drug involved in motor vehicle crashes. Capturing alcohol concentration whenever a driver or non-motorist is tested will provide an

accurate assessment of the role of alcohol involvement. The type of test used to obtain the alcohol concentration also is important information to collect.

P20. Law Enforcement Suspects Drug Use

Definition: Driver or non-motorist involved in the crash suspected by law enforcement to have used drugs.

Attributes:

- No
- Yes
- Unknown

Rationale: Drug-related crashes remain a serious traffic safety problem. Identifying crashes in which drugs may have been involved will help evaluate the effectiveness of programs to decrease the incidence of driving while under the influence of drugs.

P21. Drug Test

Definition: Indication of the presence of drug test, type, and result. Excludes drugs administered

post-crash. See Drug Test Result (PL3) to document drug name.

Attributes: Subfield 1:

- **Test Status:**
 - Test Not Given
 - Test Refused
 - Test Given
 - Unknown if Tested

Subfield 2:

- Type of Test:
 - Blood
 - Urine
 - Other

Subfield 3:

- **Drug Test Result:**
 - Positive
 - Negative
 - Unknown

Rationale: Identifying drug-related crashes help develop and evaluate programs directed at

reducing their involvement. Whenever evidence of other drug use is available, it should be captured.

Level 5: Non-Motorists (includes occupants of motor vehicles not in transport and occupants of non-motor vehicle transportation devices)

P22. Non-Motorist Number

Definition: The unique number assigned to the non-motorist involved in the crash.

Attribute:

Sequential Number (uniquely identifying the non-motorist involved in the crash)

Rationale: Important for management/administration and evaluation. Needed to determine number and type of non-motorists involved in crash. Needed to track non-motorist action before the crash as well as injuries sustained.

P23. Non-Motorist Action/Circumstance Prior to Crash

Definition: The action of the non-motorist immediately prior to the crash and an indication of whether the non-motorist was walking/cycling to/from school.

Attributes: Subfield 1:

- Action/Circumstances:
 - Crossing Roadway
 - Waiting to Cross Roadway
 - Walking/Cycling Along Roadway with Traffic (In or Adjacent to Travel Lane)
 - Walking/Cycling Along Roadway Against Traffic (In or Adjacent to Travel Lane)
 - Walking/Cycling on Sidewalk
 - In Roadway Other
 - Adjacent to Roadway (e.g., Shoulder, Median)
 - Working in Trafficway (Incident Response)
 - Other
 - None
 - Unknown

Subfield 2:

- Going to or from School (K-12)
 - No
 - Yes

Unknown

Rationale: The development of effective roadway design and operation, education, and enforcement measures to accommodate pedestrians and bicyclists and prevent crashes with motor vehicles is enhanced by the collection of the actions and circumstances prior to the crash.

P24. Non-Motorist Actions/Circumstances at Time of Crash

Definition: The actions/circumstances of the non-motorist that may have contributed to the

crash. This data element is based on the judgment of the law enforcement officer

investigating the crash.

Attributes: Subfield 1:

Non-Motorist Contributing Action/Circumstance 1

- No Improper Action
- Dart/Dash
- Failure to Yield Right-Of-Way
- Failure to Obey Traffic Signs, Signals, or Officer
- In Roadway Improperly (Standing, Lying, Working, Playing)
- Disabled Vehicle Related (Working on, Pushing, Leaving/Approaching)
- Entering/Exiting Parked/Standing Vehicle
- Inattentive (Talking, Eating, etc.)
- Not Visible (Dark Clothing, No Lighting, etc.)
- Improper Turn/Merge
- **Improper Passing**
- Wrong-Way Riding or Walking
- Other
- Unknown

Subfield 2:

Non-Motorist Contributing Action/Circumstance 2 See attributes in Subfield 1

Rationale: The development of effective roadway design and operation, education, and enforcement measures to accommodate pedestrians and cyclists and prevent crashes with motor vehicles is enhanced by the collection of the actions and circumstances at the time of the crash.

P25. Non-Motorist Location at Time of Crash

Definition: The location of the non-motorist with respect to the roadway at the time of crash.

Attributes:

- Intersection Marked Crosswalk
- Intersection Unmarked Crosswalk
- Intersection Other
- Midblock Marked Crosswalk
- Travel Lane Other Location
- Bicycle Lane
- Shoulder/Roadside
- Sidewalk
- Median/Crossing Island
- **Driveway Access**
- Shared-Use Path or Trail
- Non-Trafficway Area
- Other
- Unknown

Rationale: The development of effective roadway design and operation, education, and enforcement measures to accommodate pedestrians and cyclists and prevent crashes with motor vehicles is enhanced by the collection of the location of the non-motorist at the time of crash.

P26. Non-Motorist Safety Equipment

Definition: The safety equipment(s) used by the non-motorist.

Attributes: Subfield 1:

- Safety Equipment Used by Non-Motorist
 - None
 - Helmet
 - Protective Pads Used (elbows, knees, shins, etc.)
 - Reflective Clothing (jacket, backpack, etc.)
 - Lighting
 - Other
 - Not Applicable

Unknown

Subfield 2:

Safety Equipment Used by Non-Motorist See attributes in Subfield 1

Rationale: Used to evaluate effectiveness of non-motorist safety equipment. Important to calculate usage statistics for the development and evaluation of the effectiveness of educational countermeasures. The use of two sub-fields allows for the recording of two types of safety equipment, such as a helmet and reflective clothing.

P27. Unit Number of Motor Vehicle Striking Non-Motorist

Definition: Number assigned to identify the motor vehicle that struck the non-motorist in the

crash.

Attribute:

Unit number of motor vehicle that was the first motor vehicle to strike the non-motorist

Rationale: Used for tracking. Important when multiple motor vehicles are involved in the crash.

Level 6: All Injured

P28. Transported to First Medical Facility By

Definition: Type and identity of unit providing transport to the first medical facility receiving the

patient.

Attributes: Subfield 1:

- Source of Transport to First Medical Facility
 - **Not Transported**
 - **EMS Air**
 - **EMS Ground**
 - Law Enforcement
 - Other
 - Unknown

Subfield 2:

EMS Response Agency Identifier ID for EMS agency that responds

Subfield 3:

EMS Response Run Number

Subfield 4:

Name or Number of Medical Facility Receiving Patient

Important to trace victim from the scene of crash through the health care system. Facilitates linkage of injured crash victims with Emergency Medical Services data files.

Derived and Linked Data Elements

These data elements should be derived from the data elements collected at scene or extracted from other databases linked to the crash database.

Crash Data Elements Derived From Collected Data

Crash-derived data elements are derived from the computerized crash scene information. Depending on the system used, they could be derived automatically by electronic data collection systems or they could be generated when the data are computerized and merged at the local, regional or State level. These derived data elements are generally not collected by law enforcement at the scene.

CD1. Crash Severity

Definition: The severity of a crash based on the most severe injury to any person involved in the

crash.

Source: Derived from **Injury Status (P5)** for each person involved in the crash.

Attributes:

Fatal Injury (K)

- Suspected Serious Injury (A)
- Suspected Minor Injury (B)
- Possible Injury (C)
- Property-Damage-Only (O)
- Unknown

Rationale: Provides a classification of the severity of the crash for the user without having to search through the person level records. This simplifies the use of the crash data file for producing reports by crash severity.

CD2. Number of Motor Vehicles Involved

Definition: The total number of motor vehicles (automobiles, single-unit trucks, truck

combinations, motorcycles, etc.) that are involved in the crash.

Source: Derived by counting the number of motor vehicles involved in a crash as indicated in

Motor Vehicle Unit Type and Number (V2).

Attribute:

Number of motor vehicles involved

Rationale: Provides for the user a count of the number of motor vehicles involved in the crash

without having to count the number of motor vehicle records. This simplifies the use of the crash data file for producing reports in which the number of involved motor

vehicles is needed.

CD3. Number of Motorists

Definition: The total number of motorists refers to the count of occupants of motor vehicles in

transport involved in the crash.

Source: Derived by counting the number of motorists involved in the crash as indicated in

Occupant's Motor Vehicle Unit Number (P6), Seating Position (P7) and excluding the

occupants of motor vehicles not in transport listed in **Person Type (P4).**

Attribute:

Number of Motorists

Rationale: Provides for the user a count of the number of occupants of motor vehicles involved in

the crash without having to count the number of person level records. This simplifies the use of the crash data file for producing reports or carrying out analyses in which

the number of motorists is needed or in identifying crashes involving motorists.

CD4. Number of Non-Motorists

Definition: The total number of non-motorists refers to the count of non-occupants (pedestrians,

pedalcyclists, etc.) or occupants of motor vehicles not in transport involved in a crash.

Source: Derived by counting the number of non-motorists involved in the crash as indicated in

Non-Motorist Number (P22).

Attribute:

Number of Non-Motorists

Rationale: Provides for the user a count of the number of non-motorists involved in the crash

without having to count the number of non-motorist records. This simplifies the use of the crash data file for producing reports in which the number of non-motorists is

needed or in identifying crashes involving non-motorists.

CD5. Number of Non-Fatally Injured Persons

Definition: The total number of persons injured, excluding fatalities within 30 days, in the crash.

Source: Derived by counting the number of persons with suspected serious, suspected minor

or possible injuries resulting from the crash as indicated in **Injury Status (P5)**.

Attribute:

Number of Non-Fatally Injured Persons

Rationale: Provides for the user a count of the number of persons injured in the crash without

having to search through the person level records. This simplifies the use of the crash data file for producing reports in which the number of injured persons is needed.

CD6. Number of Fatalities

Definition: The total number of fatalities (motorists and non-motorists) that resulted from injuries

sustained as the result of a specific motor vehicle crash. In reporting fatality statistics, a 30-day counting rule is generally used for highway safety statistics. This rule provides that only deaths that occur within 30 24-hour periods of a crash will be counted for

statistical purposes.

Source: Derived by counting number of persons fatally injured in the crash from Fatal Injury (K)

listed in Injury Status (P5).

Attribute:

Number of Fatalities (persons killed within 30 24-hour periods of a crash).

Rationale: Provides for the user a count of the number of persons fatally injured in the crash

without having to search through the person level records. This simplifies the use of the crash data file for producing reports in which the number of fatalities is needed or

in identifying crashes involving a fatality.

CD7. Alcohol Involvement

Definition: Law enforcement suspected or documented that at least one driver or non-motorist

involved in the crash had used alcohol. Includes both alcohol use under the legal limit

and at or over the legal limit.

Source: Derived from the driver and non-motorist Law Enforcement Suspects Alcohol Use

(P18), Alcohol Test (P19).

Attributes:

No

Yes

Unknown

Rationale: Provides a way for the user to easily identify alcohol-related crashes without having to

search through the person level records.

CD8. Drug Involvement

Definition: Law enforcement suspected or documented that at least one driver or non-motorist

involved in the crash had used drugs.

Source: Derived from the driver and non-motorist Law Enforcement Suspects Drug Use (P20),

Drug Test (P21).

Attributes:

No

Yes

Unknown

Rationale: Provides a way for the user to easily identify drug-related crashes without having to

search through the person level records.

CD9. Day of Week

Definition: The day of the week on which the crash occurred.

Source: Derived from the Crash Date and Time (C3).

Attributes:

Sunday

- Monday
- Tuesday
- Wednesday
- Thursday
- Friday
- Saturday

Rationale: Permits the user to quickly obtain this information for crash analyses without having to

translate the date.

Person Data Elements Derived From Collected Data

This data element is easily generated after the crash data are collected at the scene and computerized. Depending on the system used, it could be derived automatically by electronic data collection systems, or it could be generated when data are merged at the local, regional and/or State level.

PD1. Age

Definition: The age in years of the person involved in the crash

Source: This data element is derived from **Date of Birth (P2)** and **Crash Date and Time (C3).**

Attribute:

• Age in years

Rationale: Age is necessary to determine the effectiveness of safety countermeasures

appropriate for various age groups.

Person Data Elements Obtained After Linkage to Other Data

Person "linked" data elements are obtained after linkage to crash, driver history, injury and/or other State data. When a State does not have the capability to link to other State data, as many of the person "linked" data elements as possible should be collected at the scene.

Level 3: All Drivers

PL1. Driver License Restrictions

Definition: Restrictions assigned to an individual's driver license by the license examiner.

Source: Obtained by linking Driver License Number, Class, CDL and Endorsement (P12) for

in-State drivers to the driver license number in the driver history data system.

Attributes: Subfield 1:

Driver Restrictions 1

- None
- Corrective Lenses
- Mechanical Devices (special brakes, hand controls, or other adaptive devices)
- Prosthetic Aid
- Automatic Transmission
- Outside Mirror
- Limited to Daylight Only
- Limited to Employment
- Learner's Permit Restrictions
- Intermediate License Restrictions
- Limited-Other
- CDL Intrastate Only
- Motor Vehicles Without Air Brakes
- Military Vehicles Only
- Except Class A Bus
- Except Class A and Class B Bus

- Except Tractor-Trailer
- Farm Waiver
- Other

Subfield 2:

Driver Restriction 2

See attributes for Subfield 1

Subfield 3:

Driver Restriction 3

See attributes for Subfield 1

Rationale: Used to identify if a driver involved in crash has limitations on their driver license.

PL2. Driver License Status

Definition: The current status of an individual's driver license at the time of the crash.

Source: Obtained by linking Driver License Number, Class, CDL and Endorsement (P12) with

the Driver History data file.

Attributes: Subfield 1:

- Type Applicable for This Person
 - Non-CDL Driver license
 - Non-CDL Restricted Driver license (Learner's permit, Temporary/Limited, Graduated Driver license, etc.)
 - Commercial Driver License (CDL)

Subfield 2:

- Status
 - Not Licensed
 - Valid License
 - Suspended
 - Revoked
 - Expired
 - Canceled or Denied
 - Disqualified (CDL)
 - Unknown

Rationale: Used to identify if a driver involved in crash is in compliance with the limitations of their driver license.

PL3. Drug Test Result

Definition: Results of tests performed to determine presence of drugs.

Source: Obtained by linking Driver License Number, Class, CDL and Endorsement (P12), Name

of Person Involved (P1), and Drug Test (P21) to the information in the data system

containing test results.

Attributes: Subfield 1:

- Drug 1
 - Marijuana
 - Cocaine
 - Opiate
 - Amphetamine
 - PCP
 - Other Controlled Substance
 - Other Drug (excludes post-crash drugs)

Subfield 2:

Drug 2

See attributes in Subfield 1

Subfield 3:

Drug 3

See attributes in Subfield 1

Subfield 4:

Drug 4

See attributes in Subfield 1

Rationale: Drug test results are needed to verify drug use to help develop and evaluate programs

directed at reducing their involvement. Whenever evidence of "other drug" use is

available, it should be captured.

Level 6: All Injured Persons

PL4. Injury Area

Definition: The primary or most obvious area of the person's body injured during the crash.

Source: Obtained by linking current identifiers for the person, such as **Date of Birth (P2)**, **Sex**

(P3), Transported to First Medical Facility By (P28), and crash location information including Crash Date and Time (C3), Crash County (C4), Crash City/Place (C5), Crash Location (C6), Source of Information (C10), etc., to pre-hospital EMS, emergency department, and/or hospital discharge data files. Linkage to the National Emergency Medical Services Information Service (NEMSIS) is recommended, if possible, to obtain

this data.

Attributes:

Area of injury as indicated in a matrix or narrative in the EMS records or as a hospital discharge code (ICD-9-CM, or ICD-10, if implemented) in the emergency department, hospital or insurance records. The following list represents the major areas of the body subject to injury.

- Head
- Face
- Neck
- Thorax (chest)
- Abdomen and Pelvis
- Spine
- Upper Extremity
- Lower Extremity
- Unspecified

Rationale: This type of information will help to distinguish between multiple injuries in the same crash and help evaluate motor vehicle design, restraint, and safety equipment.

PL5. Injury Diagnosis

Definition: Type of injury inflicted to primary Injury Area (PL4).

Source: Obtained from linked crash and injury data systems (EMS, emergency department, and/or hospital discharge). Linkage to the National Emergency Medical Services

Information Service (NEMSIS) is recommended, if possible, to obtain this data.

Attribute:

 Description of the injury according to data elements included in the files being linked such as the body areas and types of injuries listed on the crash and EMS records and/or the ICD-9 (or ICD-10, if implemented) codes listed on the hospital discharge records.

Rationale: Important to distinguish between multiple injuries in the same crash and help evaluate motor vehicle design, restraint and safety equipment.

PL6. Injury Severity

Definition: The injury severity for a person involved in a crash as determined through linkage of

crash and injury outcome records.

Attributes:

Attributes for this element may differ by state depending on which clinical health

dataset crash records are linked to and the system of injury classification states choose. States may opt to collect a clinically-derived score, such as the Injury Severity Score (ISS) or the Maximum Abbreviated Injury Scale (MAIS) or develop a taxonomy similar to that of Injury Status (P5). The following is provided only as an example of a list of attributes states may choose:

- **Fatal**
- Serious
- Moderate
- Minor
- No Injury
- Unknown

Rationale: Necessary for more precise injury outcome analysis and evaluation. Clinically derived crash injury assessments are critical to improve behavioral and roadway safety investments.

Roadway Data Elements Obtained After Linkage to Other Data

Roadway data elements are generated by linking crash to roadway inventory and highway data. The data elements used for linkage include Crash Location (C6) and others as necessary depending upon the type of roadway inventory system implemented by the State. When a State does not have a roadway inventory, as many of the data elements as possible should be collected at the scene.

The Model Inventory of Roadway Elements (MIRE) Guideline complements MMUCC and greatly expands on the number of MMUCC Roadway Data Elements.

RL1. Bridge/Structure Identification Number

Definition: A unique federal inspection/inventory identifier assigned to a bridge, underpass,

overpass, or tunnel bridge/structure that is also linkable to the National Bridge

Inventory.

Source: Obtained by linking Crash Location (C6) to the National Bridge Inventory file.

Attribute:

Number as described in Recording and Coding Guide for the Structure Inventory and Appraisal of the Nation's Bridges, December 1988, Federal Highway Administration,

item 8 and HPMS/90, item 77.

Rationale: Important to link specific geometric data describing the bridge/structure for problem identification analysis and for determining the relationship between bridge/structure

characteristics and crashes.

RL2. Roadway Curvature

Definition: The measurement of the curvature in the roadway expressed in terms of its radius,

length, and superelevation. The unit of measurement is feet.

Source: Obtained by linking Crash Location (C6) to the Roadway Inventory data. See Roadway

Alignment and Grade (V16).

Attributes:

Not Applicable

Subfield 1:

- Curve:
 - Radius

Subfield 2:

Length

Subfield 3:

Superelevation

Rationale: Curve data is used in searching for and diagnosing high-crash locations. Important for determining relationship between horizontal alignment-related crashes to guide future highway design, speed limits, and driver skill training (motorcycle curve entering speed, etc.).

RL3. Grade

Definition: The inclination of the roadway expressed in the rate of rise or falls in feet per 100 feet

(percent) of horizontal distance.

Source: Obtained by linking Crash Location (C6) to the Roadway Inventory data. See Roadway

Alignment and Grade (V16).

Attributes: Subfield 1:

Direction of Slope:

• Up (+) or Down (-)

Subfield 2:

- Percent of Slope:
 - Nearest Percent of Slope

Rationale: Used to identify possible causes and countermeasures for a high crash location.

RL4. Part of National Highway System

Definition: Designation as part of the National Highway System.

Source: Obtained by linking **Crash Location (C6)** to the Roadway Inventory data.

Attributes:

Yes

No

Unknown

Rationale: Important to monitor highway safety on the National Highway System.

RL5. Roadway Functional Class

Definition: The character of service or function of streets or highways. The classification of rural

and urban is determined by State and local officials in cooperation with each other and approved by the Federal Highway Administration, U.S. Department of Transportation.

Source: Obtained by linking Crash Location (C6) to the Roadway Inventory data.

Attributes:

Rural:

- Principal Arterial-Interstate
- Principal Arterial-Other
- Minor Arterial
- Major Collector
- Minor Collector
- Local
- Unknown Rural
- Urban:
 - Principal Arterial-Interstate
 - Principal Arterial-Other Freeway or Expressway
 - Principal Arterial-Other
 - Minor Arterial
 - Collector
 - Local
 - Unknown Urban
- Unknown

Rationale: Important for comparing crash rates/safety experience of highways of similar design

characteristics so as to identify those highways or highway sections that have abnormal rates/experience for future improvements as well as generalized study of the highways in a region or State. Knowledge of the land use is needed in analyzing crashes as part of a network analysis.

RL6. Annual Average Daily Traffic

Definition: The average number of motor vehicles passing a point on a trafficway in a day, for all

days of the year, during a specified calendar year.

Source: Obtained by linking **Crash Location (C6)** to the Roadway Inventory data.

Attributes: Subfield 1:

AADT Year

Subfield 2:

AADT

Subfield 3:

Truck (over 10,000 lbs.) Percentage

Subfield 4:

Motorcycle Percentage

Rationale: Important to normalize crash data to account for exposure.

RL7. Widths of Lane(s) and Shoulder(s)

Definition: Widths (in feet) of the lane(s) and of the shoulder(s) where crash occurred.

Source: Obtained by linking **Crash Location (C6)** to the Roadway Inventory data.

Attributes: Subfield 1:

Lane Width

Subfield 2:

• Right Shoulder Width

Subfield 3:

Left Shoulder Width

Rationale: Important to monitor the association of lane/shoulder widths and the frequency of crashes.

RL8. Width of Median

Definition: Width from travel lane edge to travel lane edge of the portion of divided highway separating the road for traffic in opposing directions where the crash occurred. If a

crash occurs at a mid-block section, the median width is based on the mid-block

section. If the crash occurs at an intersection, the median width is based on the median widths at the intersection.

Source: Obtained by linking **Crash Location (C6)** to the Roadway Inventory data.

Attribute:

Width of Median

Rationale: Important to monitor the need for medians to protect motorists from oncoming traffic.

RL9. Access Control

Definition: The degree that access to abutting land is fully, partially, or not controlled by a public

authority. Full access control provides access only at interchanges (interstate, etc.). Partial access control provides no private access. No access control permits private

access (driveway, etc.).

Source: Obtained by linking Crash Location (C6) to the Roadway Inventory data.

Attributes:

Full Access Control

Partial access Control

No Access Control

Rationale: Highly correlated with crash rates and, therefore, useful in identifying high hazard

locations. Important to guide future highway design and traffic control.

RL10. Railway Crossing ID

Definition: A unique US DOT/AAR number assigned for identification purposes to a railroad

crossing by a state highway agency in cooperation with the Federal Railroad

Administration.

Source: Obtained by linking Crash Location (C6) to State or Federal Railway Administration

Attribute:

State specific number assigned by a State in cooperation with the American

Association of Railroads.

The data are used in high crash locations as well as high-risk corridors. Important for Rationale:

determining the need for additional controls and evaluating the efficacy of various types of controls.

RL11. Roadway Lighting

Definition: Type of roadway illumination.

Source: Obtained by linking **Crash Location (C6)** to the Roadway Inventory data.

Attributes:

No Lighting

• Spot Illumination on One Side

• Spot Illumination on Both Sides

• Continuous Lighting on One Side

Continuous Lighting on Both Sides

Rationale:

Recognized as having a benefit to safe highway operations. Information about the presence of lighting is an important element in analysis of a spot location, a section of highway, or a network analysis. Important for determining the effects of highway illumination on nighttime crashes to guide future installations.

RL12. Pavement Markings, Longitudinal

Definition: The longitudinal markings (paint, plastic, or other) used on the roadway surface to

guide or control the path followed by drivers.

Attributes: Subfield 1:

Edgeline Presence/Type

- No Marked Edgeline
- Standard Width Edgeline
- Wide Edgeline
- Other

Subfield 2:

- Centerline Presence/Type
 - No Marked Centerline
 - Standard Centerline Markings
 - Centerline With Centerline Rumble Strip

Subfield 3:

- Lane Line Markings
 - No Lane Markings
 - Standard Lane Line
 - Wide Lane Line

Rationale: Important to know about the existence of pavement markings for the analysis of crash

data. Useful for determining the effects of various types of longitudinal markings on

various types of crashes to guide future applications.

RL13. Presence/Type of Bicycle Facility

Definition: Any road, path, or way which is specifically designated as being open to bicycle travel,

regardless of whether such facilities are designated for the exclusive use of bicycles or

are to be shared with other transportation modes.

Source: Obtained by linking Crash Location (C6) to the Roadway Inventory data.

Attributes: Subfield 1:

- Facility
 - None
 - Wide Curb Lane
 - Marked Bicycle Lane
 - Unmarked Paved Shoulder
 - Separate Bicycle Path/Trail
 - Unknown

Subfield 2:

- Signed Bicycle Route
 - Yes
 - No
 - Unknown
 - Not Applicable

Rationale:

Needed to determine usage and safety of bicycle facilities. Needed to determine the location of bicycle crashes in relation to a bicycle facility. Important for ascertaining the relative safety performance of various types/classes of bike paths to guide future design/operation decisions.

RL14. Traffic Control Type at Intersection

Definition: Type of traffic control device at intersection where crash occurred.

Source: Obtained by linking Crash Location (C6) to the Roadway Inventory data.

Attributes:

- No Control
- Stop Signs on Cross Street Only
- All-Way Stop Signs

- All-Way Flasher (red on cross street)
- All-Way Flasher (yellow on main, red on all legs)
- Yield Signs on Cross Street Only
- Signals Pre-Timed (2 Phase)
- Signals Pre-Timed (multi-phase)
- Signals Semi-Actuated (2 Phase)
- Signals Semi-Actuated (multi-phase)
- Signals Fully Actuated (2 Phase)
- Signals Fully Actuated (multi-phase)
- Other
- Unknown

Rationale: Important to understand the relationship between crashes at intersections and the type of traffic control device present.

RL15. Mainline Number of Lanes at Intersection

Definition: Number of through lanes on the mainline approaches of an intersection, including all

lanes with through movement (through and left-turn, or through and right-turn) but

not exclusive turn lanes.

Source: Obtained by linking **Crash Location (C6)** to the Roadway Inventory data.

Attributes:

- One Lane
- Two Lanes
- Three Lanes
- Four to Six Lanes
- Seven or More Lanes
- Unknown

Rationale: Important to describe the intersection.

RL16. Cross-Street Number of Lanes at Intersection

Definition: Number of through lanes on the side-road approaches at intersection including all

lanes with through movement (through and left-turn, or through and right-turn) but

not exclusive turn lanes.

Source: Obtained by linking **Crash Location (C6)** to the Roadway Inventory data.

Attributes:

- One Lane
- Two Lanes
- Three Lanes
- Four to Six Lanes
- Seven or More Lanes
- Unknown

Rationale: Important to describe the intersection.

RL17. Total Volume of Entering Vehicles

Definition: Total entering vehicles for all approaches of an intersection.

Source: Obtained by linking **Crash Location (C6)** to the Roadway Inventory data.

Attributes: **Subfield 1:**

AADT Year

Subfield 2:

AADT

Rationale: Important to understand volume of crashes as a measure of exposure for the mainline

approaches.

Glossary

Acronyms

AAMVA American Association of Motor Vehicle Administrators

AAR Association of American Railroads

AASHTO American Association of State Highway and Transportation Officials

ANSI American National Standards Institute

ASCE Association of State and Community Engineers

ATSIP Association of Traffic Safety Information Professionals

FARS Fatality Analysis Reporting System

FHWA Federal Highway Administration

FMCSA Federal Motor Carrier Safety Administration

GHSA Governors Highway Safety Association

HSIS Highway Safety Information System

IACP International Association of Chiefs of Police

IPTM Institute of Police Technology and Management

ITE Institute of Transportation Engineers

MMUCC Model Minimum Uniform Crash Criteria

NASS-CDS National Automotive Sampling System Crashworthiness Data System

NASS-GES National Automotive Sampling System General Estimates System

NCIC National Crime Information Center

NCSA National Center for Statistics and Analysis

NHTSA National Highway Traffic Safety Administration

PDO Property Damage Only

SAE Society of Automotive Engineers

TRCC Traffic Records Coordinating Committee

US DOT United States Department of Transportation

MMUCC Data Element Attribute Terminology

Data element definitions are provided in the Data Elements section, pages 1 through 63. In general, ANSI D16.1 *Manual on Classification of Motor Vehicle Traffic Accidents* provides greater definitional detail than contained in this glossary. Examples and graphic depictions of many MMUCC definition attributes are available on www.mmucc.us.

Data Term	Element	Definition
Acceleration /	C16	A lane in the roadway that is designated for vehicles to either
Deceleration Lane		increase vehicle speed to reach traffic speed, or to reduce speed.
Access Control	RL9	The degree that access to abutting land in connection with a
		highway is fully, partially, or not controlled by public authority.
Activity Area	C19	Located adjacent to actual work area, whether workers and
		equipment were present or not.
Advance Warning	C19	Located after the first warning sign but before the work area.
Area		
Age	PD1	Years of age for the person involved in the crash.
Air Bag Deployed	P9	Deployment status of an air bag relative to position of the
		occupant.
Alcohol/Involvement	CD7	A flag to indicate that at least one driver or non-motorist involved
		in the crash is suspected by law enforcement to have used
		alcohol.
Alcohol Test	P19	Indication of presence of alcohol test, type, and result.
Alignment	V16	The geometric characteristics or layout of a roadway. Alignment is
	RL2	usually subdivided into horizontal and vertical alignment. Includes
		straight, curve left, curve right.
Alphanumeric	V1, V4	Consisting of alphabetic and numerical symbols.
Identifier	P12	
Angle	C9	A crash where two motor vehicles impact at an angle. For
		example, the front of one motor vehicle impacts the side of
		another motor vehicle.
Annual Average Daily	RL6	The average number of motor vehicles passing a point on a
Traffic		roadway in a day, for all days of the year, during a specified
		calendar year.
Asleep or Fatigued	P17	Driver experienced a temporary loss of consciousness or was
		operating in a reduced physical and mental capacity due to
		weariness, medication, or other drugs.

Data Term	Element	Definition
At Intersection but no Crosswalk	P25	Person at an area that contains a crossing or connection of two or more roadways not classified as a driveway access but without the street crossing distinctly indicated for pedestrian crossing by lines or other markings on the surface of the roadway.
ATV	V8	All Terrain Vehicle
Auto Transporter	V29	Describes a cargo body type that is specifically designed to transport multiple, fully assembled automobiles. Single-unit flatbed tow-trucks hauling cars DO NOT qualify. Auto transporters are typically configured as truck-trailers.
BAC	P19	Blood Alcohol Concentration
Backing	V18	A start from a parked or stopped position in the direction of the rear of the motor vehicle.
Back-up	C15	An accumulation of traffic caused by vehicles slowing or stopping the traffic flow.
Bicycle Facility, Presence/Type of	RL13	Any road, path, or way which is specifically designated as being open to bicycle travel regardless of whether such facilities are designated for the exclusive use of bicycles or are to be shared with other transportation modes.
Bicycle Lane	P25	A bikeway adjacent to travel lanes which has been designated for preferential or exclusive use by pedalcyclists through striping, signage or pavement markings.
Bicycle Violation	P15	The disregard, intentionally or unintentionally, of the rules or laws governing the operation of a bicycle as a transport device in the location where the violation occurred.
Blowing Sand, Soil Dirt	C11	Earthen particles being blown about by the wind, reducing visibility.
Blowing Snow	C11	Wind-driven snow that reduces visibility. Blowing snow can be falling snow or snow that has already accumulated but is picked up and blown by strong winds.
Booster Seat	P8	A "belt-positioning seat" that positions a child on a vehicle seat to improve the fit of the child in a lap and shoulder seat belt system.
Bridge	C7 V20, V21	A structure, including supports, carrying a roadway, railroad, etc., over an obstruction such as water, a railway, or another roadway, having an opening of 20 feet or more measured along the center of the structure.
Bridge Overhead	C7	Any part of a bridge that is over the reference or subject roadway.
Structure	V20, V21	In crash reporting, this typically refers to the beams or other structural elements supporting a bridge deck.

Data Term	Element	Definition
Bridge – Pier or	C7	Support for a bridge structure including the ends (abutments).
Support	V20, V21	
Bridge/Structure	RL1	A unique federal inspection/inventory identifier assigned to a
Identification		bridge, underpass, overpass, or tunnel that is also linkable to the
Number		national bridge inventory.
Bridge Rail	C7	A barrier attached to a bridge deck or a bridge parapet to restrain
	V20, V21	motor vehicles, pedestrians or other users.
Bus	C18, V8	A motor vehicle with seating for transporting nine or more
	V22, V28	persons, including the driver.
	V29, PL1	
Cable Barrier	C7	Refers to a flexible barrier system which uses several cables
	V20, V21	typically supported by steel posts. These can be used on the
		roadside or as a median barrier. These barriers are designed to
		help lessen impact or keep vehicles within the confines of the
		road.
Cargo Body Type	V29	A description of the vehicle's primary cargo carrying capacity.
Cargo/Equipment	C7	As a non-collision event in First Harmful Event or Most Harmful
Loss or Shift	V20, V21	Event, the loss or shift would have to cause damage to the motor
		vehicle or occupants that is transporting the cargo/equipment or
		the cargo or equipment itself. If cargo/equipment is lost and
		strikes another vehicle that is a collision event. As a non-collision
		event in the Sequence of Events, a cargo/equipment loss or shift
		is not necessarily harmful. For example, the loss or release of the
		goods being transported from the cargo compartment of the
		truck, or the shifting off position of the load affecting its balance.
Cargo Loss	V19	Is used for a vehicle when its initial harmful event involves striking
		another vehicle, person, or property (a collision event) by virtue
		of a load/cargo that falls from or is propelled by the vehicle. For
		example, "Cargo Loss" would be selected for a log truck if, in the
		initial harmful event, logs fall from a log truck onto the top of a
		vehicle in an adjacent lane.
Cargo Tank	V29	A single-unit truck, truck/trailer, or tractor semi-trailer having a
		cargo body designed to transport dry bulk (fly, ash, etc.), liquid
2 1/	1/0	bulk (gasoline, milk, etc.) or gas bulk (propane, etc.).
Cargo Van	V8	A cargo van is any van where the area behind the driver or cab is
		designed for transporting cargo or operated for general
		commercial use.

Data Term	Element	Definition
Changing Lanes	V18	Shift from one traffic lane to another traffic lane while moving in
		the same direction.
Charter/Tour	V22	A company providing transportation on a for-hire basis and
		demand-response basis, usually round-trip service for a tour
		group or outing.
Child Safety Seat	P8	Child passenger seated in a forward or rear facing child safety
Used		seat. This does not imply correct use or placement of the seat.
Collision Event	C9	Harmful events that involve the collision of a motor vehicle in
		transport with another motor vehicle, other property, animal or
		pedestrian.
Collision with Fixed	C7	A motor vehicle in transport strikes a an impact attenuator/crash
Object	V20, V21	cushion, bridge overhead structure, bridge pier or support, bridge
		rail, culvert, curb, ditch, embankment, guardrail face or end,
		concrete traffic barrier, standing tree, utility pole/light support,
		traffic sign or signal support, fence, mailbox, or other fixed object.
Collision with Person,	C7	A motor vehicle in transport strikes a pedestrian, pedal cycle,
Motor Vehicle, or	V20, V21	railway vehicle, animal, motor vehicle in transport, parked motor
Non-Fixed Object		vehicle, struck by falling, shifting cargo or anything set in motion
		by motor vehicle, work zone/maintenance equipment, or other
		moveable object.
Commercial Driver	P12	The type of commercial motor vehicle that a licensed driver has
License Class (CDLC)		been examined on and/or approved to operate. This information
		is obtained by linkage to the driver license file.
Commercial Motor	V28	A commercial motor vehicle is any motor vehicle used for the
Vehicle	PL2	transportation of goods, property or people in interstate or
		intrastate commerce.
Concrete Traffic	C7	Refers to the longitudinal traffic barriers constructed of concrete
Barrier	V20, V21	and located on the outside of the road surface, in a median, or in
		gore areas. This includes all temporary concrete barriers
		regardless of location (i.e., temporary barrier on a bridge being
	010	used to control traffic during bridge repair/construction).
Construction Zone	C19	See Work Zone.
Crash Cushion	C7	See Impact Attenuator.
	V20, V21	

Data Term	Element	Definition
Cross Median/Centerline	V20	Is used when a vehicle completely crosses the median and enters the shoulder or travel lanes on the opposite side of a divided highway. It also includes crossing over the center line of a two-way, undivided highway. This also includes unstabilized situations involving vehicles completely crossing over a continuous left-turn lane.
Crossover	C16	Area in the median of a divided trafficway where motor vehicles are permitted to travel cross the opposing lanes of traffic or do a U-turn.
Crossover-related	C16	A crash on approach to or exit from a crossover related to the movement of traffic units through the crossover.
Culvert	C7 V20, V21	An enclosed structure providing free passage of water under a roadway with a clear opening of less than twenty feet measured along the center of the roadway.
Curb	C7 V20, V21	A raised edge or border to a roadway. Curbs may be constructed of concrete, asphalt or wood typically have a face height of less than 9 inches.
Dark – Lighted	C12	The scene of the crash is illuminated at night, or another period of darkness, by street lamps or other man-made light sources.
Dark - Not Lighted	C12	The scene of the crash is not illuminated at night, or another period of darkness, by street lamps or other man-made light sources.
Dark – Unknown if Lighted	C12	It is known that the crash occurred at night or during another period of darkness, but it is not known if the crash scene was illuminated by a man-made light source.
Dart/Dash	P24	Non-motorist entering from off the roadway, including running, jogging, or stumbling, etc.
Dawn	C12	The time that marks the beginning of the twilight before sunrise.
Daylight	C12	Whenever the sun is above the horizon at a given location.
Debris	C15	Object(s) in the roadway that may have contributed to the crash, such as cardboard boxes, trash, or vehicle parts or other materials that have fallen from another vehicle.
Deployed Air Bag – Combination	P9	More than one air bag deploys, including front driver and front passenger, front and side, or front, side and other, etc. Refer to Appendix M.
Deployed Air Bag – Front	P9	Driver or front seat passenger air bag is out of its cover and protruding into driver compartment. Bag is fully or partially deflated or inflated. Refer to Appendix M.

Data Term	Element	Definition
Deployed Air Bag –	P9	Curtain air bag is out of its cover and protruding into driver or
Curtain		passenger compartment. Bag is fully or partially deflated or
		inflated. Refer to Appendix M.
Deployed Air Bag –	P9	Air bag on side of motor vehicle is out of its cover and protruding
Side		into occupant compartment. Bag is fully or partially deflated or
		inflated. Refer to Appendix M.
Deployed Air Bag –	P9	A knee air bag, air belt, or other new air bag technology is
Other		deployed. Refer to Appendix M.
Deployment	P9	Not known if air bag is out of its cover and protruding into
Unknown		occupant compartment.
Disabling Damage	V19, V24	Damage that precludes departure of the motor vehicle from the
		scene of the crash in its usual daylight-operating manner after
		simple repairs. As a result, the motor vehicle had to be towed, or
		carried from crash scene, or assisted by an emergency motor
		vehicle.
Divided Highway	V14	Roadway travel in opposite directions that is physically separated
		by a median that is painted, raised, suppressed, etc. Excludes
		2-way continuous left turn lanes.
DOT-Compliant	P8	Motorcycle helmets that are compliant with Federal Motor
Motorcycle Helmet		Vehicle Safety Standards typically weigh approximately 3 pounds,
		have an inner liner at least one-inch thick of firm polystyrene
		foam, have an inside label that states the manufacturer, model,
		and date of manufacture, and have a DOT sticker on the back of
		the helmet. A DOT sticker alone is not sufficient evidence to
		indicate that the helmet is DOT-compliant, as counterfeit stickers
		have been found affixed to non-compliant helmets.
Driver	P4	An occupant who is in actual physical control of a motor vehicle
		or, for an out- of-control motor vehicle, an occupant who was in
		control until control was lost.
Driveway	C16	A driveway is a private way which provides vehicular access to the
		public from a trafficway to property, parking, or loading areas
		outside the boundaries of the trafficway, but is considered to be
		not open to the public for transportation purposes as a trafficway.
		A driveway is outside the trafficway and is typically not provided
		an official identification name or number.

Data Term	Element	Definition
Driveway Access	C16	A traffic accident that (I) occurs adjacent to a driveway, (2) is not a
Related		driveway access accident, and (3) results from an activity,
		behavior, or control related to the movement of traffic units onto
		or out of a driveway.
Drug Involvement	CD8	A flag indicating that at least one driver or non-motorist involved
		in the crash was suspected by law enforcement to have used
		drugs.
Dump	V29	A cargo body type that can be tilted or otherwise manipulated to
		discharge its load by gravity.
Electronic	P16	Includes cell phone, smart phone, pager, 2-way radio and other
Communication		devices enabling the driver and/or occupants of the vehicle to
Device		communicate with others not located in the vehicle.
Embankment	C7	Earthen structure used to support a channel or roadway.
	V20, V21	
Emergency	V11	The authorized emergency vehicle has been dispatched to an
Operation,		incident or has initiated an emergency operation and is using an
Emergency		audible siren and/or has illuminated its emergency lighting
Equipment in Use		devices. The emergency vehicle operator is using or is prepared to
		use emergency vehicle maneuvers as allowed by state law.
Emergency	V11	The authorized emergency vehicle has been dispatched to an
Operation,		incident or has initiated an emergency operation and has no
Emergency		emergency lighting or audible siren in use. The emergency vehicle
Equipment not in Use		operator may be using emergency vehicle maneuvers as allowed
		under state law. Examples: a police car in the last mile
		approaching a bank robbery; transport of a patient in an
		ambulance for which lights and sirens are not used per protocol.
EMS Response	P28	Identifier for EMS agency that responds to the crash.
Agency Identifier		
EMS Response Run	P28	Usually documented on EMS Run Report
Number		
Endorsements	P12	Issued to drivers after successfully completing a specialized test
		that qualifies them to operate that specific type of vehicle.
Entrance/Exit Ramp	C16	Crash occurs on an approach to or exit from a roadway or results
		from an activity, behavior or control related to the movement of
		traffic units entering or exiting a ramp.

Data Term	Element	Definition
Exceeded Speed Limit	P13	When a motor vehicle is traveling above the posted/statutory speed limit on certain designated roadways and/or by certain types of vehicles; e.g., for trucks, buses, motorcycles, on bridge, at night, in school zone, etc.).
Extent of Damage	V19	Estimation of total damage to the motor vehicle caused by the crash. Disabling damage implies damage to the motor vehicle that is sufficient to require the motor vehicle to be towed or carried from the scene.
External Distraction	P16	Driver distractions that occur outside the vehicle, such as a crash in the next lane or on the other side of the median, automated highway signs, interesting objects in the sky, fire off the roadway, etc.
Failure to Keep in Proper Lane	P14	Driver did not maintain position in appropriate travel lane.
Failed to Yield Right-of-Way	P14	Driver failed to yield right-of-way to another motor vehicle or non-occupant as required.
Farm Waiver	PL1	Waiver granted for the operation of farm motor vehicles.
Fatal Injury (K)	P5 CD1	A fatal injury is any injury that results in death within 30 days after the motor vehicle crash in which the injury occurred. If the person did not die at the scene but died within 30 days of the motor vehicle crash in which the injury occurred, the injury classification should be changed from the attribute previously assigned to the attribute "Fatal Injury."
Fell/Jumped from	C7	Motor vehicle occupant either involuntarily fell or intentionally
Motor Vehicle	V20, V21	leapt from the vehicle.
FIPS Code	C4, C5	Federal Information Processing Standards for coding states, counties, and cities, which can be accessed on the Internet at www.gsa.gov.
Fire/Explosion	C7 V20, V21	A fire or explosion that was the cause or result of the crash. A fire/explosion is a non- collision harmful event.
Flagger	V17	A traffic control person controlling traffic with a flag applicable to the motor vehicle at the crash location.
Flashing Traffic Control Signal	V17	A traffic control signal that is flashing or a single light flashing red or yellow.
Flatbed	V29	A single-unit truck, truck/trailer, or tractor/semi-trailer whose body is without sides or roof, with or without readily removable stakes which may be tied together with chains, slats, or panels. This includes trucks transporting containerized loads.

Data Term	Element	Definition
Followed Too Closely	P14	Driver was positioned at a distance behind another motor vehicle
		or non- occupant that was too close to permit safe response to
		any change in movement or behavior by the other motor vehicle
		or non-occupant.
Four-Way	C17	Where two roadways cross or connect.
Intersection		
Freezing Rain or	C11	A fine mist or rain passing from a liquid to a solid state due to
Freezing Drizzle		temperature drop.
Front Seat – Left Side	P7	Driver seat for motor vehicle or motorcycle.
Front Seat – Right	P7	Passenger seat to right of driver and next to the door.
Side		
Front Seat – Middle	P7	Passenger seat between driver and right seat passenger
Front to Front	C9	The front end of one vehicle collides with the front end of another
		vehicle, while the two vehicles are traveling in opposite
		directions.
Front to Rear	C9	The front end of one vehicle collides with the back of another
		vehicle, while the two vehicles are traveling in the same direction.
Full Access Control	RL9	Authority to control access is exercised to give preference to
		through traffic by providing access connections with selected
		public roads only, by prohibiting crossings at grade or direct
		private driveway connections.
Functional Damage	V19	Damage that is not disabling, but affects operation of the motor
		vehicle or its parts.
Geographic	C6	Computerized system that associates information with specific
Information System		geographic locations, for example roadway characteristics by
(GIS)		latitude/longitude.
Glare	C14	A very harsh, bright, dazzling light that impairs vision.
Global Positioning	C6	A system of satellites that transmit geographic locations in terms
System (GPS)		of latitude and longitude.
Going to or from	P23	The non-motorist was walking or cycling to school during normal
School (K-12)		arrival time or from school during normal dismissal time.
Golf Cart	V8	A self-propelled vehicle not designed primarily for operation on
		roadways. A golf cart has a design speed of less than 20 miles per
		hour, at least three wheels in contact with the ground, and an empty weight of not more than 1,300 lbs.
		empty weight of not more than 1,000 lbs.

Data Term	Element	Definition
Gore	C8	An area of land where two roadways diverge or converge. The
		area is bounded on two sides by the edges of the roadways, which
		join at the point of divergence or convergence. The direction of
		traffic must be the same on both sides of these roadways. The
		area includes shoulders or marked pavement, if any, between the
		roadways.
Grade	V16	The inclination of a roadway, expressed in the rate of rise or fall in
		feet (meters) per 100 feet (meters) of horizontal distance.
		Includes level, hillcrest, uphill, downhill, sag (bottom).
Grain/Chips/Gravel	V29	Describes a cargo body type used for hauling these or other
Truck		similar bulk commodities. They may be referred to as "open
		hoppers" or "belly dumps."
Gross Combination	V27	The value specified by the manufacturer(s) as the recommended
Weight Rating		maximum loaded weight of a combination (articulated) motor
(GCWR)		vehicle. This is for truck tractors and single-unit trucks pulling a
		trailer(s). GCWR is the sum of the gross vehicle weight ratings
		(GVWR) of all units, power unit and its trailer(s).
Gross Vehicle Weight	V27	The value specified by the manufacturer as the recommended
Rating (GVWR)		maximum loaded weight of a single motor vehicle. This rating
		includes the maximum rated capacity of a vehicle, including the
		base vehicle, mounted equipment and any cargo and passengers.
		Most of the time, the GVWR is the sum of the maximum rated
		capacity of the axles of the vehicle.
Guardrail	C7	A longitudinal barrier consisting of posts and rails.
	V20, V21	
Guardrail End	C7	The end of the guardrail.
	V20, V21	
Guardrail Face	C7	Surface area of the guardrail other than the end.
	V20, V21	
Harmful Event	C7	Occurrence of injury or damage.
	V20, V21	
Hazardous Materials	V30	Any substance or material which has been determined by the U.S.
		Secretary of Transportation to be capable of posing an
		unreasonable risk to health, safety, and property when
		transported in commerce and which has been so designed under
		regulations of the US DOT.

Data Term	Element	Definition
Hazardous Materials	V30	A Hazardous Materials Placard is a sign required to be affixed to
Placard		any motor vehicle transporting quantities of hazardous
		materials in quantities above the thresholds established by the
		U.S. Department of Transportation, or other authorized entity.
		This placard identifies the hazard class division number, 4-digit
		hazardous material identification number or name of the
		hazardous material being transported.
Helmet, Other than	P8	A helmet that is not a DOT-compliant motorcycle helmet. This
DOT-Compliant		includes bicycle helmets, skateboard helmets, and novelty
Motorcycle Helmet		helmets. Motorcycle helmets that are compliant with Federal
		Motor Vehicle Safety Standards typically weigh approximately 3
		pounds, have an inner liner at least one-inch thick of firm
		polystyrene foam, have an inside label that states the
		manufacturer, model, and date of manufacture, and have a DOT
		sticker on the back of the helmet. A DOT sticker alone is not
		sufficient evidence to indicate that the helmet is DOT-compliant,
		as counterfeit stickers have been found affixed to non-compliant
		helmets.
Helmet, Unknown if	P8	A helmet was worn by the motorcycle rider, but the investigating
DOT-Compliant		officer cannot determine if it is a DOT-compliant motorcycle
Motorcycle Helmet		helmet.
Helmet Used	536	Safety helmet worn by non-motorist (bicyclist, skateboarder,
Tiennet osea	P26	etc.).
	C7	
Highway Traffic Sign		etc.).
	C7	etc.).
Highway Traffic Sign	C7 V20, V21	etc.). A sign intended to guide, regulate, or inform highway users.
Highway Traffic Sign	C7 V20, V21 C7	etc.). A sign intended to guide, regulate, or inform highway users.
Highway Traffic Sign Highway Traffic Post	C7 V20, V21 C7 V20, V21	etc.). A sign intended to guide, regulate, or inform highway users. A pole, post, or structure constructed to support a highway sign.
Highway Traffic Sign Highway Traffic Post Hillcrest	C7 V20, V21 C7 V20, V21 V16	etc.). A sign intended to guide, regulate, or inform highway users. A pole, post, or structure constructed to support a highway sign. The top of a hill.
Highway Traffic Sign Highway Traffic Post Hillcrest	C7 V20, V21 C7 V20, V21 V16	etc.). A sign intended to guide, regulate, or inform highway users. A pole, post, or structure constructed to support a highway sign. The top of a hill. The change in horizontal direction of a roadway determined at
Highway Traffic Sign Highway Traffic Post Hillcrest	C7 V20, V21 C7 V20, V21 V16	etc.). A sign intended to guide, regulate, or inform highway users. A pole, post, or structure constructed to support a highway sign. The top of a hill. The change in horizontal direction of a roadway determined at the point of curvature (pc) and expressed in terms of direction,
Highway Traffic Sign Highway Traffic Post Hillcrest Horizontal Alignment	C7 V20, V21 C7 V20, V21 V16 RL2	etc.). A sign intended to guide, regulate, or inform highway users. A pole, post, or structure constructed to support a highway sign. The top of a hill. The change in horizontal direction of a roadway determined at the point of curvature (pc) and expressed in terms of direction, degree of curve and length.
Highway Traffic Sign Highway Traffic Post Hillcrest Horizontal Alignment	C7 V20, V21 C7 V20, V21 V16 RL2	etc.). A sign intended to guide, regulate, or inform highway users. A pole, post, or structure constructed to support a highway sign. The top of a hill. The change in horizontal direction of a roadway determined at the point of curvature (pc) and expressed in terms of direction, degree of curve and length. International Classification of Diseases, 9th edition, and 10th
Highway Traffic Sign Highway Traffic Post Hillcrest Horizontal Alignment	C7 V20, V21 C7 V20, V21 V16 RL2	etc.). A sign intended to guide, regulate, or inform highway users. A pole, post, or structure constructed to support a highway sign. The top of a hill. The change in horizontal direction of a roadway determined at the point of curvature (pc) and expressed in terms of direction, degree of curve and length. International Classification of Diseases, 9th edition, and 10th edition in process, developed by the World Health Organization
Highway Traffic Sign Highway Traffic Post Hillcrest Horizontal Alignment	C7 V20, V21 C7 V20, V21 V16 RL2	etc.). A sign intended to guide, regulate, or inform highway users. A pole, post, or structure constructed to support a highway sign. The top of a hill. The change in horizontal direction of a roadway determined at the point of curvature (pc) and expressed in terms of direction, degree of curve and length. International Classification of Diseases, 9th edition, and 10th edition in process, developed by the World Health Organization and maintained in the U.S. by the Centers of Disease Control,

Data Term	Element	Definition
Identification	V1, V3, V4	A unique number that identifies a person, crash, motor vehicle,
Number	V26, RL1	bridge/structure, etc.
Immersion, Full or	C7	Entry of a vehicle into liquid so that it is completely covered or
Partial	V20, V21	there is damage to the vehicle or harm to an occupant.
Impact	C7	A barrier at a spot location, less than 25 ft. (7.6 m) away, designed
Attenuator/Crash	V20, V21	to prevent an errant motor vehicle from impacting a fixed object
Cushion		hazard by gradually decelerating the motor vehicle to a safe stop
		or by redirecting the motor vehicle away from the hazard.
Incident Response	V10	Government vehicles typically equipped with a variety of tools,
		emergency medical equipment, traffic cones and control signs,
		absorbent material (for responding to spills), emergency and work
		lighting. These multi-purpose response units are intended to
		assist law enforcement, fire and rescue personnel with trafficway
		incident management.
In Parking Lane or	C8	Crash location outside the roadway in a space designated for
Zone		parking motor vehicles.
In Roadway – Other	P23	Non-motorist in roadway, such as a child playing or a mechanic
		working on a motor vehicle.
In Transport	Multiple	The term "in-transport" denotes the state or condition of a
		transport vehicle which is in motion or within the portion of a
		transport way ordinarily used by similar transport vehicles. When
		applied to motor vehicles, "in-transport" means on a roadway or
		in motion within or outside the trafficway. A transport vehicle
		which is also a working motor vehicle at the time of the
		unstabilized situation is not "in-transport." In roadway lanes used
		for travel during some periods and for parking during other
		periods, a parked motor vehicle should be considered to be
		in-transport during periods when parking is forbidden.
Indian Nation	P10	A federally recognized Indian tribe with sovereign authority to
		interact on a government-to-government basis directly with
		federal agencies.
Interchange	C16	A system of interconnecting roadways in conjunction with one or
		more grade separations, providing for the movement of traffic
		between two or more roadways on different levels.
Intercity	V22	A company providing for-hire, long-distance passenger
		transportation between cities over fixed routes with regular
		schedules (for example, Greyhound bus service between major
		cities).

Intermediate License PL1 The Intermediate License is the second stage of obtaining a ful license privilege under most Graduated Driver's License (GDL) programs. It is typically for drivers between the ages of 16 and and does not require total supervision during daylight hours (each of the supervision during the hours of midnight to 5 am). An	
Restrictions license privilege under most Graduated Driver's License (GDL) programs. It is typically for drivers between the ages of 16 and and does not require total supervision during daylight hours (example 1) adult supervision during the hours of midnight to 5 am). An	
programs. It is typically for drivers between the ages of 16 and and does not require total supervision during daylight hours (e adult supervision during the hours of midnight to 5 am). An	
and does not require total supervision during daylight hours (e adult supervision during the hours of midnight to 5 am). An	17,
adult supervision during the hours of midnight to 5 am). An	
	,
Intermediate Driver License may be suspended or revoked und	er
certain violations. Other conditions may include conviction-fre	
performance, seat-belt use for occupants, and some age	
restrictions for passengers. If any restriction is violated, this GI)L
restriction period can be extended.	_
Intermittent or C19 Type of work zone designating temporary activity that may mo	ve
Moving Work or shift frequently.	
International License P11 Driver license issued by country other than Canada, Mexico or	
(other than Mexico or U.S.	
Canada)	
Intersection C16, C17 An area which 1) contains a crossing or connection of two or m	ore
roadways not classified as driveway access and 2) is embraced	
within the prolongation of the lateral curb lines, or, if none, the	د
lateral boundary lines of the roadways. Where the distance alo	
a roadway between two areas meeting these criteria is less that	
33 feet, the two areas and the roadway connecting them are	
considered to be parts of a single intersection.	
Intersection as Part of C17 Refer to Appendices G and H.	
Interchange	
Intersection Related C16 A traffic accident in which the first harmful event (1) occurs on	an
approach to or exit from an intersection and (2) results from a	n
activity, behavior or control related to the movement of traffic	
units through the intersection.	
Interstate Carrier V26 A commercial vehicle in the United States where the transit	
between the points of origin and termination does not occur	
entirely with the borders of the state of origin. A motor carrier	
that has authority to operate across state lines. Interstate	
operators are required to have a USDOT Number by the Federa	al
Motor Carrier Administration.	

Data Term	Element	Definition
Intrastate Carrier	V26	A motor carrier that operates entirely within the state and does not have the authority to engage in interstate commerce. Intrastate operators are not required to have a USDOT Number by the Federal Motor Carrier Safety Administration; however, some states do require that certain intrastate operators secure a USDOT Number.
Island	P25	A cement or grassy area in the middle of a trafficway.
Jackknife	C7 V20, V21	An uncontrolled articulation between a tractor and trailer(s) that occurs at any time during the crash sequence.
КАВСО	P5 CD1	A functional measure of the injury severity for any person involved in the crash. K-Fatal Injury, A-Suspected Serious Injury, B-Suspected Minor Injury, C-Possible Injury, and O-No Apparent Injury.
L-Intersection	C16	This is a two-armed intersection in which one road intersects with another road but neither road extends beyond the other road.
Lane	V14	A strip of roadway used for single line of motor vehicles.
Lane Closure	C19	A type of work zone.
Lane Line	V14	A pavement marking used to separate traffic traveling in the same direction. Lane lines are normally 4 to 6 inches wide.
Lane Shift/Crossover	C19	A type of work zone.
Lap Belt Only Used	P8	Use of a lap safety belt either because the motor vehicle is equipped only with lap belt or because the shoulder belt is not in use.
Law Enforcement Reporting Agency Identifier	C10	A unique identifier for the law enforcement agency that provided information on the crash report.
Learner's Permit Restrictions	PL1	The Learner's Permit is the first stage of obtaining a full license privilege under most Graduated Driver's License (GDL) programs. It is typically for drivers between 14 and 16 years of age, and typically requires total adult supervision, seat-belt use for occupants, and conviction-free performance. If any restriction is violated, this GDL restriction period can be extended.
Leaving Travel Lane	V18	A motor vehicle moving outside the travel lane.
Light Support	C7 V20, V21	A pole or post constructed to support lighting for the highway.
Light Truck	V8, V28	Trucks (van, mini-van, panel, pickup, sport utility) of 10,000 lbs GVWR or less.

Data Term	Element	Definition
Lighting	P26	Non-motorist use of lights on his/her person or on a motor vehicle not in transport or transport vehicles other than motor vehicle as safety equipment
Linear Referencing System (LRS)	C6	A standardized data format that provides the ability to create complex overlays of multiple events or occurrences along a route to support corridor planning, pavement rehabilitation, or other complex analysis.
Link Node System	C6	A system that assigns an identifier to each segment of roadway and to specific points or nodes that are useful to reference the location of a crash.
Low Speed Vehicle	V8	A low speed vehicle (LSV) is a motor vehicle with four or more wheels whose top speed is greater than 20 miles per hour, but not greater than 25 miles per hour. LSVs are required to be equipped with basic items of safety equipment: headlamps, stop lamps, turn signal lamps, tail lamps, reflex reflectors, parking brake, windshields of either type AS-1 or type AS-5 glazing, rearview mirrors, seat belts and vehicle identification numbers (VINs).
Mainline Number of Lanes at Intersection	RL15	Number of "thru" lanes on the mainline approaches at intersection including all lanes with "thru" movement ("thru" and left-turn, or "thru" and right-turn) but not exclusive turn lanes.
Maintenance Zone	C19	Refer to Work Zone.
Manually Operating an Electronic Communication Device	P16	The driver was in the act of manually manipulating an electronic communication device (cell phone, smart phone, hand-held radio, etc.). The types of device manipulation include dialing, texting, and typing.
Marked Crosswalk	P25	That portion of the roadway that is distinctly indicated for pedestrian crossing by lines or other markings on the surface of the roadway.
Median	C8	An area of trafficway between parallel roads separating travel in opposite directions. A median should be four or more feet wide.
Medical Facility	P28	The hospital, clinic, or trauma center that received the patient for treatment.
Medium/Heavy Truck	V8	A truck with a GVWR greater than 10,000 pounds.
Minor Damage	V19	Damage that does not affect the operation of or disable the motor vehicle in transport.

Data Term	Element	Definition
Moped	V8	Possessing two wheels in contact with the ground, a seat or
		saddle for driver and passenger, a steering handle bar, and a
		brake horsepower not exceeding 2 HP. Unlike motorcycles, a
		moped by definition cannot include an enclosure.
Motor Carrier	V26	The legal business entity, individual, partnership, corporation, or
		organization that directs, controls, and is responsible for the
		transportation of goods, property or people.
Motor Carrier	V26	Identification number, name and address of an individual
Identification		partnership or corporation responsible for the transportation of
		persons or property as indicated on the shipping manifest.
Motorcoach	V8	A bus with a gross vehicle weight rating (GVWR) of 11,793
		kilograms (26,000 pounds) or greater, 16 or more designated
		seating positions (including the driver), and at least 2 rows of
		passenger seats, rearward of the driver's seating position, that are
		forward-facing or can convert to forward-facing without the use
		of tools. Motorcoach includes buses sold for intercity, tour, and
		commuter bus service, but does not include a school bus, or an
		urban transit bus sold for operation as a common carrier in urban
		transportation along a fixed route with frequent stops.
Motor Home	V8	A van where a frame-mounted recreational unit is added behind
		the driver or cab area or mounted on a bus/truck chassis that is
		suitable to live in and drive across the country.
Motor Vehicle in	C7	A motor vehicle is any motorized (mechanically or electrically
Transport	V20, V21	powered) road vehicle not operated on rails. When applied to
		motor vehicles, "in-transport" refers to being in motion or on a
		roadway. Inclusions: motor vehicle in traffic on a highway,
		driverless motor vehicle in motion, motionless motor vehicle
		driverless motor vehicle in motion, motionless motor vehicle abandoned on a roadway, disabled motor vehicle on a roadway,
Motorcycle	V8	abandoned on a roadway, disabled motor vehicle on a roadway,
Motorcycle	V8	abandoned on a roadway, disabled motor vehicle on a roadway, etc.
Motorcycle	V8	abandoned on a roadway, disabled motor vehicle on a roadway, etc. A motor vehicle with two or three wheels in contact with the
Motorcycle	V8	abandoned on a roadway, disabled motor vehicle on a roadway, etc. A motor vehicle with two or three wheels in contact with the ground (excluding trailers suitable for motorcycle hauling) and
Motorcycle	V8	abandoned on a roadway, disabled motor vehicle on a roadway, etc. A motor vehicle with two or three wheels in contact with the ground (excluding trailers suitable for motorcycle hauling) and having a seat or a saddle for driver and passenger as well as
Motorcycle	V8	abandoned on a roadway, disabled motor vehicle on a roadway, etc. A motor vehicle with two or three wheels in contact with the ground (excluding trailers suitable for motorcycle hauling) and having a seat or a saddle for driver and passenger as well as possessing wheel rim diameters of 10 inches or more. A

Data Term	Element	Definition
National Highway	RL4	Includes 160,000 miles of major highways that link most of the
System		U.S. These highways include interstates, principal arterials,
		strategic highway networks, major strategic highway network
		connectors, and intermodal connectors.
No Access Control	RL9	Includes all sections that do not meet the criteria for full or partial
		access control.
No Apparent Injury	P5	No apparent injury is a situation where there is no reason to
(O)	CD1	believe that the person received any bodily harm from the motor
		vehicle crash. There is no physical evidence of injury and the
		person does not report any change in normal function.
Non-Collision Event	Multiple	Any motor vehicle crash event not involving a collision. Includes
		overturn/rollover, fire/explosion, immersion, jackknife,
		cargo/equipment loss or shift, equipment failure, separation of
		units, ran off road right or left, cross median, cross centerline,
		downhill runaway, fell/jumped from motor vehicle, thrown or
		falling object.
Non-Emergency,	V10, V11	The authorized emergency vehicle has been dispatched to an
Non-Transport		incident or has initiated operation in a non-emergency mode and
		is not transporting passengers, such as patients or suspects. The
		emergency vehicle operator is not using emergency lighting,
		audible siren or emergency vehicle maneuvers.
Non-Emergency	V11	The authorized emergency vehicle has been dispatched to an
Transport		incident or has initiated a transport-related operation in a
		non-emergency mode. The emergency vehicle operator is not
		using emergency lighting, audible siren or emergency vehicle
		maneuvers. Example: transport of a suspect from one location to
		another or interfacility transport of a patient in an ambulance to a
		nursing home.
Non-Highway Work	C15	Maintenance or other types of work occurring near or in the
		trafficway but not related to the trafficway.
Non-Junction	C16	Roadway that is not an intersection or a connection between a
		driveway access and a roadway other than a driveway access.
Non-Motorist	P4	Any person other than an occupant of a motor vehicle in
		transport. This includes pedestrians, bicyclists, other cyclists,
		occupants of other motor vehicles not in transport and occupants
		of transport vehicles other than motor vehicles.

Data Term	Element	Definition
Non-Trafficway	C2	Is used for motor vehicle crashes where both of these conditions apply: (1) the unstabilized situation originates outside the boundaries of the trafficway and (2) no harmful event occurs within the boundaries of the trafficway. Example 1: A motor vehicle is driving in a parking aisle (outside the trafficway) and crashes into a parked motor vehicle. Example 2: A motor vehicle is driving on a dirt trail (not a recognized trafficway), and overturns.
Not a Bus	V22	Vehicles that do not have a bus body type <i>and</i> are not being used as a bus in the accident. This should be used for vehicles with less than 9 seats (including the driver) and personal-use vans with 9 or more seats (including the driver).
Not in Commerce/	V26	Any government vehicle whether it is operated by the local, state,
Government		or federal government. In most circumstances, the government-owned vehicle will not have a USDOT Number.
Not in Commerce/	V26	Personal rental vehicles (e.g., U-Haul, Ryder, Penske) that qualify
Other Truck		by size (Over 10,000 lbs. GVWR/ GCWR) that are operated by a private individual. In these situations the rental company <i>is not</i> the carrier and should not be recorded.
Obstruction in Roadway	C15	A blockage in the roadway, such as that caused by a fallen tree or a large boulder.
Off-Roadway,	C8	The first harmful event is off the roadway, but the location of the
Location Unknown		property line is unknown.
On Roadway	C8	The portion of the trafficway normally designed for vehicular traffic.
Originating Agency Identifier (ORI Codes)	C10	A unique identifier for each law enforcement agency that is assigned by the Department of Justice.
Other [Motor Vehicle Body Type]	V8	Includes farm equipment, heavy machinery, and unconventional motor vehicles not associated with other defined Motor Vehicle Body Type categories.
Other Activity,	P16	The driver was in the act of using an electronic device for some
Electronic Device		purpose other than communicating, such as operating a navigation device, playing a game, or watching a video.
Other Cyclist	P4	Non-motorist using a non-motorized pedal-powered vehicle other than a bicycle, such as a unicycle or adult tricycle.
Other Fixed Object	C7 V20, V21	Other fixed objects include walls, buildings, tunnels, etc.

Data Term	Element	Definition
Other Inside the	P16	Other distractions inside the vehicle affecting the driver. This may
Vehicle		include actions taken by the driver such as eating, drinking,
		smoking, etc., or distractions within the vehicle originating from
		neither the driver nor passengers, such as a pet or flying insect.
Other Non-Collision	C7	1) driving off a cliff where damage is not the result of an overturn
	V20, V21	or a collision with a fixed object, (2) an unbelted passenger hits
		his or her head on the roof of a vehicle and is injured, when the
		vehicle travels over a sharp dip in the road, (3) situations where a
		passenger is sickened or dies due to carbon monoxide fumes
		leaking from a motor vehicle in transport. (4) This also includes
		when an occupant of a vehicle is run over by his/her own vehicle
		after falling from the vehicle.
Other Non-Fixed	C7	A collision with an object other than a motor vehicle in-transport,
Object	V20, V21	a pedestrian, another road vehicle in transit, a parked motor
		vehicle, a railway vehicle, a pedalcycle, an animal, or a fixed
		object. Fallen trees are one example.
Other Post, Pole, or	C7	Post, pole or support that does not include a highway safety sign.
Support	V20, V21	
Other Traffic Barrier	C7	Longitudinal barriers other than guardrails, concrete traffic
	V20, V21	barriers, or cable barriers. They may be composed of material
		such as wood or rock.
Outside the Vehicle	P16	The driver was distracted by something outside the vehicle such
		as birds or other animals or a roadside fire. This may include
		unspecified external distractions.
Outside Trafficway	C8	Not physically located on any land way open to the public as a
		matter of right or custom for moving persons or property from
		one place to another
Overtaking/Passing	V18	A motor vehicle that moves from behind a motor vehicle to being
		in front of the same motor vehicle.
Overturn/Rollover	C7	A motor vehicle that has overturned at least 90 degrees to its
	V20, V21	side.

Data Term	Element	Definition
Parked Motor Vehicle	C7, V2 V20, V21	A parked motor vehicle is a motor vehicle not in-transport, other than a working motor vehicle, that is not in motion and not located on the roadway. In roadway lanes used for travel during some periods and for parking during other periods, a parked motor vehicle should be considered to be in-transport during periods when parking is forbidden. Any stopped motor vehicle where the entirety of the vehicle's primary outline as defined by the four sides of the vehicle (e.g., tires, bumpers, fenders) and load, if any, is not within the roadway is parked.
Parking Lane	C8	An auxiliary lane primarily intended for the parking of motor vehicles.
Partial Access Control	RL9	Authority to control access is exercised to give preference to through traffic to a degree that, in addition to access connections with selected public roads, there may be some crossings at grade and some private driveway connections. However, these direct private driveway connections have been minimized through the use of frontage roads or other local access restrictions.
Partially Ejected	P10	The occupant's body was not completely thrown from the motor vehicle as a result of the impact.
Passenger	P4, P16	Occupant of motor vehicle other than the driver. In regard to driver distraction, a passenger can be the source of distraction affecting the driver.
Passenger Car/Vehicle	V8	Motor vehicles used primarily for carrying passengers.
Pedalcycle	C7 V20, V21	Includes bicycles, tricycles, unicycles, pedal cars, etc.
Pedalcyclist	P4	Any rider of a pedalcycle.
Pedestrian	C7 V20, V21 P4	A person who is not an occupant of a motor vehicle in transport or a pedalcyclist. Includes a person who is adjacent to the motor vehicle regardless of their actions.
Personal Conveyance	P4	A personal conveyance is a device, other than a transport device, used by a pedestrian for personal mobility assistance or recreation. These devices can be motorized or human powered, but not propelled by pedaling.
Person [Traffic	V17	Includes flaggers, law enforcement personnel, crossing guards,
Control Device]		etc.
Physically Impaired	P17	A condition that results in some decrease in a physical ability.

Data Term	Element	Definition
Placard Number	V30	A number included on the hazardous material placard displayed on trucks that are carrying hazardous materials. Many placards have two numbers, a four-digit number in the middle, and a one-digit number at the bottom. See Appendix K.
Pole Trailer	V29	A trailer designed to be attached to the towing vehicle by means of a reach or pole, or by being boomed or otherwise secured to the towing motor vehicle, and ordinarily used for carrying property of a long or irregular shape.
Police	V10	A vehicle equipped with police emergency devices (lights and siren) that is owned or subsidized by any local, county, State or Federal government entity. The police vehicle is presumed to be in special use at all times, although not necessarily in "emergency use." Vehicles not owned by a government entity that are used by law enforcement officers (e.g., undercover) are excluded.
Possible Injury (C)	P5 CD1	A possible injury is any injury reported or claimed which is not a fatal, suspected serious or suspected minor injury. Examples include momentary loss of consciousness, claim of injury, limping, or complaint of pain or nausea. Possible injuries are those which are reported by the person or are indicated by his/her behavior, but no wounds or injuries are readily evident.
Private Property	C2	Is used for a crash that occurs and is entirely contained within a location that is <i>not</i> owned by the public. Do <i>not</i> use this selection for crashes that originate on private property where a harmful event occurs on public property. That circumstance should be classified as "public property." For example, a crash where a driver loses control of their vehicle backing from their private driveway and impacts a vehicle on the roadway should be classified as "public property."
Property Damage	CD1	A crash that results in damage to the motor vehicle or other
Only (PDO) Protective Pads Used	D26	property, but without injury to any occupants or non-motorists.
Protective Pags Used	P26	Padded, shaped attachments were used by the non-motorist to protect specific areas of the body (elbows, knees, shins, etc.).
Public Property	C2	Is used for any crash that occurs and is entirely contained within a location that is owned by the public. Also use this attribute for crashes that originate on a location that is owned by the public where a harmful event occurs on private property. For example, a vehicle that departs the roadway and impacts a tree in a citizen's front yard should be classified as "public property."

Data Term	Element	Definition
Racing	P13	When two or more motor vehicles are engaged in a speed-related
		competition on the trafficway.
Railway Crossing	V17	Any sign, signal, or gate that warns of on-coming trains or train
Device		tracks crossing the roadway.
Railway Grade	C16	An intersection between a roadway and train tracks that cross
Crossing		each other at the same level (Grade).
Railway Vehicle	C7	Any land vehicle (train, engine) that is (1) designed primarily for
	V20, V21	moving persons or property from one place to another on rails
		and (2) not in use on a land way other than a railway.
Ran Off Roadway	C7	Failure of the driver to keep the motor vehicle on the roadway.
	V20, V21	
	P14	
Ran Red Light	P14	Driver continues through yellow caution light shortly before or
		after it turns red. This driver action is not included in the list of
		violation codes.
Rear to Rear	C9	The "rear" of a vehicle makes contact with the "rear" of another.
		This can happen when two vehicles are backing up.
Rear to Side	C 9	The "rear" of a vehicle, and not the front, makes contact with the
		side of another. This can happen when a vehicle backs up into the
		side of another vehicle.
Reflective Clothing	P26	Clothing which reflects light and also returns most of that
		reflection back along the path of the incoming light.
Riding on Vehicle	P7	Person outside of motor vehicle (on hood, running board, trunk,
Exterior		non-trailing unit, etc.) while riding.
Right of Way	P14	Area with the trafficway.
Road	Multiple	That part of a trafficway that includes both the roadway and any
		shoulder alongside the roadway. Includes designated parking
		areas on a roadway or between the roadway and curb.
Roadside	C8	The outermost part of the trafficway from the property line to
		other boundary in to the edge of the first road. Refer to Appendix
		E.
Roadway	Multiple	That part of a trafficway designed, improved, and ordinarily used
		for motor vehicle travel or, where various classes of motor vehicle
		are segregated, that part of a trafficway used by a particular class.
		Separate roadways may be provided for northbound and
		southbound traffic (as well as eastbound and westbound) or for
		trucks and automobiles. Bridle paths and bicycle paths are not
		included in this definition. Refer to Appendix E.

Data Term	Element	Definition
Roundabout	C17	Circular traffic patterns in which yield control is used on all
Roundabout	CIT	entries, circulating vehicles have the right of way, pedestrian
		access is allowed only across the legs of the roundabout behind
		the yield line and circulation is counter-clockwise and passes to
		the right of the central island.
Rut, Holes, Bumps	C15	Irregular roadway surface, either concave in the case of ruts and
Rat, Holes, Bullips	C13	holes, or convex in the case of bumps.
Sag	V16	The bottom of a hill.
School Bus	C18	A motor vehicle used for the transportation of any school pupil at
School Bus	V8	or below the 12th-grade level to or from a public or private school
	••	or school-related activity. It is externally identifiable by the color
		yellow, the words "school bus", flashing red lights located on the
		front and rear, and lettering on both sides identifying the school
		or school district served, or the company operating the bus
School Bus [Used as]	V22	Any public or private school or district, or contracted carrier
		operation on behalf of the entity, providing transportation for
		K-12 pupils.
School Zone	V17	Signs or devices which change the speed limit on road adjacent to
Sign/Device		schools on school days, signs which give advance warning of
		school and signs which warn of children crossing the road.
Second Row – Left	P7	Passenger behind driver of motor vehicle or motorcycle. Refer to
Side		Appendix N.
Second Row – Middle	P7	Passenger in middle of back seat. Refer to Appendix N.
Second Row – Right	P7	Passenger behind right front seat passenger. Refer to Appendix N.
Side		
Segway	V8	Low speed vehicle that serves as a personal motorized
		conveyance.
Separation of Units	C7	When the truck or truck tractor becomes separated from the
	V20, V21	semi-trailer and/or trailer(s) they are pulling.
Separator	C8	A separator is the area of a trafficway between parallel roads
		separating travel in the same direction or separating a frontage
		road from other roads.
Severe Crosswinds	C11	Strong air flow perpendicular to the intended path of travel.
Shared-Use Path or	P25	A bikeway physically separated from motorized vehicular traffic
Trail		by an open space or barrier and either within the highway right of
		way or an independent right of way. Shared use paths will also be
		used by pedestrians, skaters, wheelchairs, joggers and other
		non-motorized users.

Data Term	Element	Definition
Shoulder	C8	That part of a trafficway contiguous with the roadway for
		emergency use, for accommodation of stopped motor vehicles,
		and for lateral support of the roadway structure.
Shoulder and Lap Belt	P8	Occupant restraint system where both the shoulder belt and lap
Used		belt portions are connected to a buckle.
Shoulder Belt Only	P8	In a two-part occupant restraint system, only the shoulder belt
Used		portion is connected to a buckle.
Shuttle	V22	Private companies providing transportation services for their own
		employees, non-governmental organizations (such as churches
		and non-profit groups), and non-educational units of government
		(such as departments of corrections). (Examples include
		transporting people from airports, hotels, rental car companies,
		and business facility to facility.)
Sideswipe Opposite	C9	Two vehicles traveling in the opposite direction impact one
		another where the initial engagement does not overlap the
		corner of either vehicle so that there is no significant involvement
		of the front or rear surface areas. The impact then swipes along
		the surface of the vehicle parallel to the direction of travel.
Sideswipe Same	C 9	Two vehicles traveling in the same direction impact one another
		where the initial engagement does not overlap the corner of
		either vehicle so that there is no significant involvement of the
		front or rear surface areas. The impact then swipes along the
		surface of the vehicle parallel to the direction of travel.
Single-Unit Truck (3	V28	A power unit that includes a permanently mounted cargo body
or more axles)		(also called a straight truck) that has three or more axles.
Single-Unit Truck	V28	A power unit that includes a permanently mounted cargo body
(2-axle and GVWR >		(also called a straight truck) that has only two axles and a GVWR
10,000 pounds)		of over 10,000 pounds.
Skater	P4	A person wearing in-line roller skates, roller or bladed skates or
		using a skateboard.
Sleeper Section of	P7	Section in back of truck cab where occupants can sleep.
Cab (Truck)		
Slope	RL3	The change in the elevation of an element of the roadway per unit
		of horizontal length may be expressed as a percent or a ratio.
Slush	C13	Accumulated snow or ice that has partially melted.

Data Term Sport Utility Vehicle	Element V8	A motor vehicle other than a motorcycle or bus consisting primarily of a transport device designed for carrying ten or fewer persons, and generally considered a multi-purpose vehicle that is designed to have off-road capabilities. These vehicles are generally four-wheel-drive (4x4) and have increased ground clearance. A utility vehicle has a gross vehicle weight rating (GVWR) of 10,000 pounds or less. Utility vehicles with wheelbases greater than 88 inches are classified by overall width. The wheelbase and overall width should be rounded to the nearest
		inch. Sizes range from mini, small, midsize, full-size and large. Four-wheel automobiles are not considered utility vehicles.
State-Specific Identifier	V3	An identifier that uniquely identifies a given crash in a state for a specific year.
Stop Sign	V17	A six-sided red sign with "STOP" on it, requiring motor vehicles to come to a full stop and look for on-coming traffic before proceeding with caution.
Stopped in Traffic	V18	Applies to a vehicle which is stopped on the trafficway in an area normally used for vehicle travel (i.e. outside a parking lane). It includes but is not limited to motor vehicles legally stopped for a stop—sign or signal, motor vehicles stopped to turn PRIOR to initiating a turn, motor vehicles stopped in traffic due to a slowdown in traffic ahead, and motor vehicles illegally stopped in a traffic lane. A vehicle stopped in traffic may or may NOT have a driver and the vehicle engine may or may NOT be running. Most "double parked" vehicles are actually stopped in traffic rather than parked.
Struck by Falling,	C7	Motor vehicle or non-motorist is struck by cargo or other object
Shifting Cargo or Anything Set in Motion by a Motor Vehicle	V20, V21	that was set in motion by a motor vehicle. Examples include logs falling off or coming loose from a truck and striking a vehicle behind the truck, or a motor vehicle striking a parked car and pushes it into a passing pedestrian.
Superelevation	RL2	The degree to which the outside edge of a roadway is higher than the inside edge at a specified point on a curve; the change in elevation per unit distance across the roadway from inside to outside edge.

Data Term	Element	Definition
Suspected Minor Injury (B)	P5 CD1	A minor injury is any injury that is evident at the scene of the crash, other than fatal or serious injuries. Examples include lump on the head, abrasions, bruises, minor lacerations (cuts on the skin surface with minimal bleeding and no exposure of deeper tissue/muscle).
Suspected Serious Injury (A)	P5 CD1	A suspected serious injury is an injury other than fatal which results in one or more of the following: Severe laceration resulting in exposure of underlying tissues/muscle/organs or resulting in significant loss of blood, broken or distorted extremity (arm or leg), crush injuries, suspected skull, chest or abdominal injury other than bruises or minor lacerations, significant burns (second and third degree burns over 10% or more of the body), unconsciousness when taken from the crash scene, or paralysis.
Swerved or Avoided	P14	Defensive driver action to defend against an apparent danger in, on, or due to the condition of the roadway or the presence of a motor vehicle or object or non-motorist in the roadway in order to avoid a crash.
T-Intersection	C17	An intersection where two roadways connect in a perpendicular manner and one roadway does not continue across the other roadway. The roadways form a "T."
Talking on a Hand-Held Electronic Device	P16	The driver was conversing on a hand-held electronic device such as a cell phone.
Talking on a Hands-Free Electronic Device	P16	The driver was conversing using a hands-free electronic device such as a Bluetooth equipped headset/earpiece or vehicle-integrated system.
Termination Area	C19	Located after the activity area but before traffic resumes normal conditions.
Third Row – Left Side	P7	Passenger seat of left side of third row of motor vehicle or second passenger on a motorcycle. Refer to Appendix N.
Third Row – Middle	P7	Passenger seat in middle of third row of motor vehicle. Refer to Appendix N.
Third Row – Right Side	P7	Passenger seat on right side of third row of motor vehicle. Refer to Appendix N.
Through Lane	V15	Sometimes referred to as a "thru" lane, this is a lane that routes traffic straight ahead away from the local or exit lanes. Includes dual-purpose lanes where you can go through or turn.

Data Term	Element	Definition
Through Roadway	C16	A crash would have this code when it is in an Interchange area
		and it does NOT occur: 1) On an Entrance/Exit ramp 2) In an
		Intersection or related to an intersection or other junction.
Thrown or Falling	C7	A non-collision event where an Object is thrown or falls on or near
Object	V20, V21	a motor vehicle in transport at the time of the crash.
Too Fast for	P13	Traveling at a speed that was unsafe for the road, weather, traffic
Conditions		or other environmental conditions at the time.
Totally Ejected	P10	Occupant's body completely thrown from the motor vehicle as a
		result of the crash.
Towed, But Not Due	V24	The vehicle did not sustain disabling damage, but the vehicle had
to Disabling Damage		been removed from the scene of the crash by tow truck or other
		vehicle for other reasons (e.g., arrest).
Traffic Barrier	C7	A device that provides a physical limitation through which a
	V20, V21	motor vehicle would not normally pass and is designed to contain
		or redirect an errant motor vehicle.
Traffic Circle	C17	An intersection of roads where motor vehicles must travel around
		a circle to continue on the same road or leave on any intersecting
		road.
Traffic Control Device	V17	Flashing, school zone, stop, yield, warning, railway crossing
(TCD) Type		signs/signals, etc. which apply to this vehicle.
Traffic Control Signal	V17	Controls traffic movements by illuminating systematically, a
		green, yellow, or red light or by flashing a single color light.
Traffic Sign Support	C7	A pole, post or other type of support for a traffic sign.
	V20, V21	
Traffic Signal Support	C7	A pole, post or other type of support for a traffic signal.
	V20, V21	
Trafficway	Multiple	Any land way open to the public as a matter of right or custom for
		moving persons or property from one place to another. Refer to
		Appendix E.
Trafficway, Not on	C2	Is used for motor vehicle traffic crashes where the
Road		unstabilized situation does not originate on the roadway or
		shoulder and no harmful events occur on the roadway or
		shoulder. Example 1: A motor vehicle is purposely driving
		entirely on the roadside (within the trafficway), runs off the
		roadside and crashes into a tree. Example 2: A motor vehicle
		is purposely driving entirely in the median and crashes into a
		traffic sign.
		traine sign.

Data Term	Element	Definition
Trafficway, On Road	C2	Is used for motor vehicle traffic crashes where the
		unstabilized situation originates on the roadway or shoulder
		or at least one harmful event occurs on the roadway or
		shoulder. Example 1: A motor vehicle driving on a roadway
		runs off the road and crashes into a tree. Example 2: A
		motor vehicle driving on a roadway crosses the centerline
		and crashes into another motor vehicle. Example 3: A motor
		vehicle backs out of a private driveway, into the trafficway,
		and crashes into another motor vehicle on the roadway.
Trailing Unit	P7	Attached trailer of a motor vehicle or occupant of a motorcycle
Training Offic	P7	caboose.
Transit Bus	V8	A bus sold for public transportation provided by, or on behalf of, a
Transit bus	VO	State or local government, that is equipped with a stop-request
		system and that is not an over-the-road bus. An "Over-the-road
		bus" means a bus is characterized by an elevated passenger deck
		located over a baggage compartment.
Transit/Commuter	V22	
	VZZ	A government entity or private company providing passenger
[use]		transportation over fixed, scheduled routes, within primarily
		urban geographical areas. (For example, inner-city mass transit bus service.)
Transition Area	C19	Where lanes are shifted or tapered for lane closure.
Travel Lane – Other	P25	The non-motorist is in a travel lane of a roadway, but not within a
Location	123	crosswalk or intersection.
Tree, Standing	C7	Tree is upright and in the ground. A standing tree is a fixed object
	V20, V21	as opposed to a fallen tree that is a moveable object.
Truck Tractor	V28	A motor vehicle consisting of a single motorized transport device
(Bobtail)		designed primarily for pulling semi-trailers.
Truck	V28	A truck tractor that is pulling a single semi-trailer and one full-
Tractor/Doubles		trailer.
Truck	V28	A truck tractor that is pulling a semi-trailer.
Tractor/Semi-Trailer		
Truck Tractor/Triples	V28	A truck tractor that is pulling a single semi-trailer and two full-
		trailers.
Truck/Trailer	V28	A motor vehicle combination consisting of a single-unit truck and
		a trailer.

Data Term	Element	Definition
Turn Lane	Multiple	Lane designated for vehicles turning from one trafficway to
		another. This can include regular left turn or continuous left turn
		lanes. This excludes through travel lanes.
Two-way Continuous	V14	Undivided center lane that facilitates left turns by traffic from
Left Turn Lane		both directions.
Unknown if Helmet	P8	The investigating officer cannot determine if the motorcycle rider
Worn		was wearing a helmet of any kind.
Utility Pole/Light	C7	Constructed for the primary function of supporting an electric
Support	V20, V21	line, telephone line or other electrical-electronic transmission line
		or cable. This includes the support poles for roadway lighting.
Utility Zone	C19	Refer to Work Zone.
Van/Enclosed Box	V29	A single-unit truck, truck/trailer, or tractor/semi-trailer having an
		enclosed body integral to the frame of the motor vehicle.
Visual Obstruction	C14	An object that blocked the driver's sight, contributing to the crash
		(such as a bush, tree, etc.).
Warning Sign	C19, V17	A sign intended to warn traffic of existing or potentially hazardous
		conditions on or adjacent to a road.
Working	V2	A vehicle not intended for highway transport being used for
Vehicle/Equipment or	C7	construction, maintenance or utility work related to the
Work Zone /	V20, V21	trafficway. The "work" may be located within open or closed
Maintenance		portions of the trafficway, and the vehicle performing these
Equipment		activities can be within or outside the trafficway. Examples of
		working vehicles include: asphalt/steam roller paving or flattening
		a roadway, a highway maintenance crew painting lane lines on
		the road or mowing grass, a street sweeping vehicle, and a utility
		truck performing maintenance on power lines along the roadway.
Work Zone	C7, C15, C19	A work zone is an area of a trafficway where construction,
	V20, V21	maintenance, or utility work activities are identified by warning
		signs/signals/indicators, including those on transport devices (e.g., signs, flashing lights, channelizing devices, barriers,
		pavement markings, flagmen, warning signs and arrow boards
		mounted on the vehicles in a mobile maintenance activity) that
		mark the beginning and end of a construction, maintenance or
		utility work activity. It extends from the first warning sign, signal
		or flashing lights to the END ROAD WORK sign or the last traffic
		control device pertinent for that work activity. Work zones also
		include roadway sections where there is ongoing, moving (mobile) work activity such as lane line painting or roadside mowing only
		if the beginning of the ongoing, moving (mobile) work activity is
		designated by warning signs or signals.

Data Term	Element	Definition
Work Zone Crash	C19	A work zone crash is a traffic crash in which the first harmful
		event occurs within the boundaries of a work zone or on an
		approach to or exit from a work zone, resulting from an activity,
		behavior or control related to the movement of the traffic units
		through the work zone. Includes collision and non-collision
		crashes occurring within the signs or markings indicating a work
		zone or occurring on approach to, exiting from or adjacent to
		work zones that are related to the work zone. For example: 1) An
		automobile on the roadway loses control within a work zone due
		to a shift or reduction in the travel lanes and crashes into another
		vehicle in the work zone; 2) A van in an open travel lane strikes a
		highway worker in the work zone; 3) A highway construction
		vehicle working on the edge of the roadway is struck by a motor
		vehicle in transport in a construction zone; 4) a rear-end collision
		crash occurs before the signs or markings indicating a work zone
		due to vehicles slowing or stopped on the roadway because of the
		work zone activity; 5) A pickup in transport loses control in an
		open travel lane within a work zone due to a shift or reduction in
		the travel lanes and crashes into another vehicle which exited the
		work zone; 6) A tractor-trailer approaching an intersection where
		the other roadway has a work zone strikes a pedestrian outside
		the work zone because of lack of visibility caused by the work
		zone equipment. Excludes single-vehicle crashes involving
		working vehicles not located in trafficway. For example: 1) A
		highway maintenance truck strikes a highway worker inside the
		work site; 2) A utility worker repairing the electrical lines over the
		trafficway falls from the bucket of a cherry picker.
Work	C7	A motor vehicle in the act of performing construction,
Zone/Maintenance	V20, V21	maintenance, or utility work related to the trafficway. This "work"
Equipment		may be located within open or closed portions of the trafficway
		and motor vehicles performing these activities can be within or
		outside of the trafficway boundaries.
Worn,	C15	A road surface that is well used, often very smooth or shiny in
Travel-Polished		appearance.
Surface		
Wrong-Way Riding or	P24	A non-motorist walking or riding in a direction other than
Walking		required by statute.

Data Term	Element	Definition
Y-Intersection	C17	An intersection where three roadways connect and none of the
		roadways continue across the other roadways. The roadways
		form a "Y."
Yield Sign	V17	Three-sided signs that require motor vehicles to give way to other
		vehicles.

Appendix A: MMUCC 2011-2012 Expert Panel Members Contact list

Austin, Rory

Special Assistant
Office of Vehicle Safety
USDOT/NHTSA

1200 New Jersey Avenue, SE

Room: W55-320

Washington, DC 20590 Phone: 202-366-2719

E-mail: rory.austin@dot.gov

Austin, Thomas

Management Analyst

Florida Dept. of Highway Safety & Motor

Vehicles

2900 Apalachee Parkway Tallahassee, FL 32399 Phone: 850-617-3275

E-mail: thomasaustin@flhsmv.gov

Baker, Dave

Business Process Analyst Ohio State Highway Patrol 1970 West Broad St. Columbus, OH 43223

Phone: 614-752-0244

E-mail: dbaker@dps.state.oh.us

Bean, James

Crash Investigation Specialist USDOT/NHTSA 1200 New Jersey Ave., SE

Room W53-489

Washington, DC 20590 Phone: 202-366-2837

E-mail: james.bean@dot.gov

Bragan, Tom

Program Analyst USDOT/NHTSA 1200 New Jersey Ave., SE Room W53-456

Washington, DC 20590 Phone: 202-366-6978

E-mail: tom.bragan@dot.gov

Bratt, Barry

Major

Colorado State Patrol 554 Jurassic Court District Four - CSP Fruita, CO 81521 Phone: 970-858-2250

E-mail: barry.bratt@cdps.state.co.us

Carrico, John

Captain

Kentucky State Police 1266 Louisville Road, Bldg. B Frankfort, KY 40601 Phone: 502-227-8700

E-mail: johnr.carrico@ky.gov

Chappelle, Reginald

Chief

California Highway Patrol 4115 Broad Street, Suite B-10 San Luis Obispo, CA 93401

Phone: 805-549-3261

E-mail: rchappelle@chp.ca.gov

Craft, Ralph

Crash Data Analyst USDOT/FMCSA 10617 John Ayres Drive Fairfax, VA 22023 Phone: 202-366-0324

E-mail: Ralph.Craft@dot.gov

Dellinger, Ann

Epidemiologist & Team Leader Centers for Disease Control & Prevention 4770 Buford Highway NE

Atlanta, GA 30341 Phone: 770-488-4811 E-mail: amd1@cdc.gov

Edgell, Keith

Captain - District Commander Montana Highway Patrol 615A S. 27th Street Billings, MT 59101 Phone: 406-896-4356 E-mail: kedgell@mt.gov

Flemons, Dennis

Program Analyst - FARS USDOT/NHTSA 1200 New Jersey Ave., SE Room W53-448 Washington, DC 20590

Phone: 202-366-5389

E-mail: dennis.flemons@dot.gov

Gainor, Dia

Executive Director
National Association of State EMS Officials
201 Park Washington Court
Falls Church, VA 22046
Phone: 703-538-1799 x1702
E-mail: dia@nasemso.org

Gayer, John

Henderson Police Department 223 Lead St.

Henderson, NV 89015 Phone: 702-267-4547

E-mail: john.gayer@cityofhenderson.com

Hackman, Kenneth

CEO, ANSI D16 Chairman
National Institute for Safety Research, Inc.
326 Hill Top Road
Oakland, MD 21550

Phone: 301-533-0750 E-mail: ken@nisrinc.com

Hage, James

Operations/Management Consultant Florida Dept. of Highway Safety & Motor Vehicles

2900 Apalachee Parkway Tallahassee, FL 32399 Phone: 850-617-3202

E-mail: jimhage@flhsmv.gov

Haney, Kathleen

Traffic Records Coordinator State of Minnesota 444 Cedar Street - Suite 150 St. Paul, MN 55101 Phone: 651-201-7064

E-mail: kathleen.haney@state.mn.us

Harkey, David

Director
UNC Highway Safety Research Center
730 ML King Jr Blvd. - CB# 3430
Chapel Hill, NC 27599
Phone: 919-962-8705

E-mail: david_harkey@unc.edu

Harsha, Barbara

Executive Director
Governors Highway Safety Association
444 N. Capitol St., NW - Suite 722
Washington, DC 20001

Phone: 202-789-0942 E-mail: bharsha@ghsa.org

Hedegaard, Holly

EMS and Trauma Data Program Manager Colorado Dept. of Public Health & Environment 4300 Cherry Creek Drive South

Denver, CO 80246 Phone: 303-898-6752

E-mail: hollyhedegaard@gmail.com

Hedlund, Jim

Principal Highway Safety North 110 Homestead Road Ithaca, NY 14850-6216 Phone: 607-273-5645

E-mail: jhedlund@sprynet.com

Hill, Loren

Consultant & Traffic Safety Engineer 1721 Cloud Dr. Blaine, MN 55449 Phone: 651-485-9772

E-mail: lordh4141@yahoo.com

Jennings, Angelisa

Deputy Director

Virginia Highway Safety Office

2300 West Broad Street - Room 405

Richmond, VA 23220 Phone: 804-367-2026

E-mail: angelisa.jennings@dmv.virginia.gov

King, Nils

Traffic Records Coodinator Indiana Criminal Justice Institute

101 W. Washington St.- Suite 1170 East

Indianapolis, IN 46204 Phone: 317-234-4318 E-mail: nking@cji.in.gov

Lindsey, Tonja

Program Analyst USDOT/NHTSA

1200 New Jersey Ave., SE

Room W55-326

Washington, DC 20590 Phone: 202-366-0854

E-mail: tonja.lindsey@dot.gov

Madill, Christopher

Traffic Records Program Manager Washington Traffic Safety Commission 621 8th Avenue SE

Olympia, WA 98504-0944

Phone: 360-725-9884

E-mail: cmadill@wtsc.wa.gov

Martin, Robert

Sergeant

New Britain Police Department

125 Columbus Boulevard New Britain, CT 06051 Phone: 860-826-3013

E-mail: ram0265@newbritainct.gov

McDonough, John

President

National Institute for Safety Research, Inc.

788 Connolly Drive Red Lion, PA 17356 Phone: 410-330-8052

E-mail: john@nisrinc.com

McHenry, Susan

EMS Specialist USDOT/NHTSA

1200 New Jersey Ave., SE Washington, DC 20590

Phone: 202-366-6540

E-mail: susan.mchenry@dot.gov

Meaney, Robert

Chief of Police

Medfield Police Department

110 North Street

Medfield, MA 02052 Phone: 508-889-4988

E-mail: medchief@medfield.net

Miller, John

Traffic Safety Engineer

Missouri DOT

1320 Creek Trail Drive Jefferson City, MO 65109

Phone: 573-526-1759

E-mail: John.P.Miller@modot.mo.gov

Pollack, Robert

Safety Data Manager

USDOT/FHWA

1200 New Jersey Ave., SE

Washington, DC 20590

Phone: 202-366-5019

E-mail: Robert.pollack@dot.gov

Pollock, Marty

Sergeant

Tennessee Department of Safety Research Planning & Development

1150 Foster Avenue Nashville, TN 37243

Phone: 615-743-3903

E-mail: marty.pollock@tn.gov

Price, Jana

Investigator, Office of Highway Safety National Transportation Safety Board

490 L'Enfant Plaza, SW Washington, DC 20594 Phone: 202-314-6512

E-mail: pricej@ntsb.gov

Reed, Joanna

Traffic Records Research & Alaska FARS Analyst Alaska Highway Safety Office Alaska DOT & Public Facilities 3132 Channel Dr. P.O. Box 112500

Juneau, AK 99811-2500 Phone: 907-465-8532

E-mail: joanna.reed@alaska.gov

Rhea, Barbara

Chief, State Data Reporting Systems Division USDOT/NHTSA
1200 New Jersey Ave., SE
Washington, DC 20590
Phone: 202-366-2714

E-mail: barbara.rhea@dot.gov

Scott-Walls, Bonnie

Program Manager Florida Dept. of Highway Safety & Motor Vehicles 2900 Apalachee Parkway - MS 89 Tallahassee, FL 32399

Phone: 850-617-2589

E-mail: bonniescott-walls@flhsmv.gov

Sullivan, Kaye

Manager, Safety Data Analysis Ford Motor Company Fairlane Plaza South - Suite 500 330 Town Center Drive Dearborn, MI 48134 Phone: 313-594-9673

E-mail: ksulliv2@ford.com

Tan, Carol

Team Leader, Safety Management Federal Highway Administration Turner-Fairbank Highway Research Center 6300 Georgetown Pike, HRDS-20 McLean, VA 22101

Phone: 202-493-3315 E-mail: Carol.Tan@dot.gov

Wells, JoAnn

Senior Research Scientist Insurance Institute for Highway Safety 1005 N.Glebe Road - Suite 800 Arlington, VA 22201

Phone: 703 -247-1573 E-mail: jwells@iihs.org

Appendix B: Summary of Changes to the MMUCC Guideline, 3rd Edition (2008)

Crash Data Elements Collected at Scene

Element 2008	Element 2012	Element Name	New definition	New attribute(s)	Comments
C1	C1	Case Identifier			
	C2	Crash Classification	X	X	New data element with two subfields: Subfield 1 • Public Property • Private Property Subfield 2 • Trafficway, On Road • Trafficway, Not On Road • Non-Trafficway
C2	C3	Crash Date and Time			
C3	C4	Crash County	Х		Inserted "physically" before "occurred" in definition.
C4	C5	Crash City/Place			
C5	C6	Crash Location			
C6	C7	First Harmful Event		X	Changed attributes "Immersion" to "Immersion, Full or Partial" and "Animal" to "Animal (live)" Added attribute "Other Non-Motorist"
C7	C8	Location of First Harmful Event Relative to the Trafficway			
C8	C9	Manner of Crash/Collision Impact			
C9	C10	Source of Information			
C10	C11	Weather Conditions		Х	Deleted attribute "Sleet, Hail (freezing rain or drizzle" and added attributes "Sleet or Hail" and "Freezing Rain or Freezing Drizzle"
C11	C12	Light Condition			

Element 2008	Element 2012	Element Name	New definition	New attribute(s)	Comments
C12	C13	Roadway Surface Condition			
C13	C14	Contributing Circumstances, Environment		X	Changed attribute "Physical Obstruction(s)" to "Visual Obstruction(s)"
C14	C15	Contributing Circumstances, Road		Х	Added attributes: Backup Due to Prior Crash Backup Due to Prior Non-Recurring Incident Backup due to Regular Congestion Toll Booth/Plaza Related
C15	C16	Relation to Junction	X	X	Subfield 1 now "Within Interchange Area" No Yes Unknown Subfield 2 now "Specific Location" Same as old Subfield 1 "Junction" with attribute "Driveway/Alley Access Related" deleted and the following attributes added: Entrance/Exit Ramp Related Driveway Access Driveway Access
C16	C17	Type of Intersection		Х	Added attribute "L Intersection"
C17	C18	School Bus Related			
C18	C19	Work Zone-Related (Construction / Maintenance / Utility)			

Vehicle Data Elements Collected at Scene

Element 2008	Element 2012	Element Name	New definition	New attribute(s)	Comments
V1	V1	Motor Vehicle			
		Identification			
		Number (VIN)			
V2	V2	Motor Vehicle Unit			
		Type and Number			
V3	V3	Motor Vehicle	Х		Added reference to
, ,		Registration State	,		Appendix D State and
		and Year			Province Codes
V4	V4	Motor Vehicle			1 10411100 00000
V -	V T	License Plate			
		Number			
V5	V5	Motor Vehicle			
٧٥	٧٥	Make			
V6	\/C	Motor Vehicle			
Vo	V6				
\	_	Model Year			
V7	V7	Motor Vehicle			
1/2) / C	Model			A 1 1 1 11 11 11 11 11 11 11 11 11 11 11
V8	V8	Motor Vehicle Body		X	Added attribute "Golf
		Type Category			Cart" and added
					"GVWR" to attributes
					which included
					reference to weight.
					Deleted "(e.g., farm
					equipment, heavy
					machinery)" from
					attribute "Other"
V9	V9	Total Occupants in			
		Motor Vehicle			
V10	V10	Special Function of		X	Added attributes:
		Motor Vehicle in			Non-Transport
		Transport			Emergency Services Vehicle
					Incident Response
V11	V11	Emergency Motor		X	Attributes now:
		Vehicle Use		^	Not applicable
		Volucio Coo			Non-emergency,
					non-transport
					 Non-emergency
					transport
					Emergency opera-
					tion, emergency warning equipment
					not in use
					Emergency opera-
					tion, emergency
					warning equipment
					In use
V12	V12	Motor Vehicle			Unknown
V 12	V 12	Posted/Statutory			
		Speed Limit			
		орееа шин			

Element 2008	Element 2012	Element Name	New definition	New attribute(s)	Comments
V13	V13	Direction of Travel			
		Before Crash			
V14	V14	Trafficway			
		Description			
V15	V15	Total Lanes in			
		Roadway			
V16	V16	Roadway			
		Alignment and			
		Grade			
V17	V17	Traffic Control			
		Device Type			
V18	V18	Motor Vehicle			
1/40	\/40	Maneuver/Action	V		Outstand Life 1
V19	V19	Was "Area(s) of	X	Х	Subfield 1 Initial
		Impact" now "Vehicle Damage"			Contact Point on
		venicie Damage			Vehicle: Non-Collision
					12-point Clock
					Diagram (Appendix
					J)
					• Top
					UndercarriageCargo loss
					Unknown
					Subfield 2 Damaged
					Areas:
					12-point Clock Diagram (Apparedix)
					Diagram (Appendix J)
					• Top
					 Undercarriage
					All Areas
					No Damage
					Unknown Subfield 3 Extent of
					Damage:
					No Damage
					Minor Damage Tunational Damage
					Functional DamageDisabling Damage
					Unknown
V20	V20	Sequence of		Х	Changed attributes
		Events			"Immersion" to
					"Immersion, Full or
					Partial" and "Animal" to
					"Animal (live)"
					Added attribute "Other
					Non-Motorist"

Element 2008	Element 2012	Element Name	New definition	New attribute(s)	Comments
V21	V21	Most Harmful Event		Х	Changed attributes "Immersion" to "Immersion, Full or Partial" and "Animal" to "Animal (live)" Added attribute "Other Non-Motorist"
V22	V22	Bus Use			
V23	V23	Hit and Run			
V24	V24	Was "Extent of Damage/Removal" now "Towed Due to Disabling Damage"	Х	Х	New attributes: Towed Due to Disabling Damage Towed, But Not Due to Disabling Damage Not Towed
V25	V25	Contributing Circumstances, Motor Vehicle			• Not rowed
V26	V26	Motor Vehicle Identification			
V27	V27	Gross Vehicle Weight Rating / Gross Combination Weight Rating			
V28	V28	Vehicle Configuration			
V29	V29	Cargo Body Type	Х		Added reference to Appendix K Definitions for Truck Configurations and Placards
V30	V30	Hazardous Materials (Cargo Only)	Х		Added reference to Appendix K Definitions for Truck Configurations and Placards

Person Data Elements Collected at Scene

Element 2008	Element 2012	Element Name	New definition	New attribute(s)	Comments
	P1	Name of Person Involved	Х	Х	Was P12 Driver Involved
P1	P2	Date of Birth			
P2	P3	Sex			
P3	P4	Person Type			
P4	P5	Injury Status	X	Х	Revised KABCO
					attributes and definitions (refer to data element for details): • Fatal Injury (K) • Suspected Serious Injury (A) • Suspected Minor Injury (B) • Possible Injury (C) • No Apparent Injury
P5	P6	Occupant's	X		(O) Added to definition:
		Motor Vehicle Unit Number			"Persons ejected or who fall from a vehicle are still considered occupants."
P6	P7	Seating Position	X		Changed reference in definition to: "Refer to Appendix N for diagram of common vehicle types, to include ambulance seating/positioning."
P7	P8	Restraint Systems / Motorcycle Helmet Use			Added "Motorcycle" to element name and to subfield 2 name. New Subfield 2 attributes: DOT-Compliant Motorcycle Helmet Helmet, Other than DOT-Compliant Motorcycle Helmet Helmet, Unknown if DOT-Compliant No Helmet Unknown if Helmet Worn
P8	P9	Air Bag Deployed			
P9	P10	Ejection			
P10	P11	Driver License Jurisdiction			

Element 2008	Element 2012	Element Name	New definition	New attribute(s)	Comments
P11	P12	Driver License Number, Class, CDL, and			
		Endorsements			
P12		Driver Name			Deleted (Replaced by P1 Name of Person Involved)
	P13	Speed Related	X	Х	New data element: Racing Exceeded Speed Limit Too Fast for Conditions No Unknown
P13	P14	Driver Actions at Time of Crash			Deleted attributes: Exceeded Posted Speed Limit Drove Too Fast for Conditions (Refer to new element Speed Related) Replaced attribute: "Operated Motor Vehicle in Erratic, Reckless, Careless, Negligent or Aggressive Manner" with attributes "Operated Motor Vehicle in Reckless or Aggressive Manner" and Operated Motor Vehicle in Inattentive, Careless, Negligent, or Erratic Manner"
P14	P15	Violation Codes			

Element 2008	Element 2012	Element Name	New definition	New attribute(s)	Comments
P15	P16	Driver	Х	Х	Attributes:
		Distracted By			Not Distracted Manually operating an electronic communication device (texting, typing, dialing) Talking on hands-free electronic device Talking on hand-held electronic device Talking on hand-held electronic device Other activity, electronic device Passenger Other Inside the Vehicle (eating, personal hygiene, etc.) Outside the vehicle (includes unspecified external distractions) Unknown if Distracted
P16	P17	Condition at Time of Crash			Added subfield 2 (for reporting second condition)
P17	P18	Law Enforcement Suspects Alcohol Use			
P18	P19	Alcohol Test			
P19	P20	Law Enforcement Suspects Drug Use			
P20	P21	Drug Test			
P21	P22	Non-Motorist Number			

Element 2008	Element 2012	Element Name	New definition	New attribute(s)	Comments
P22	P23	Non-Motorist		X	Added 2 nd Subfield
		Action /			Going To or From
		Circumstance			School (K-12):
		Prior to Crash			No
					Yes
					Unknown
					1 st Subfield Action
					Circumstances
					Deleted attribute "Going
					to or from school (K-12)
					and deleted
					parenthetical that
					followed attribute "In
					Roadway – Other"
P23	P24	Non-Motorist			
		Actions /			
		Circumstances			
		at Time of			
_	_	Crash			
P24	P25	Non-Motorist			
		Location at			
_	_	Time of Crash			
P25	P26	Non-Motorist			
		Safety			
_	_	Equipment			
P26	P27	Unit Number of			
		Motor Vehicle			
		Striking			
		Non-Motorist			
P27	P28	Transported to	X		Added "First" to data
		First Medical			element name and to
		Facility By			definition and to subfield
					one name

Crash Derived Data Elements

Element 2008	Element 2012	Element Name	New definition	New attribute(s)	Comments
CD1	CD1	Crash Severity		Х	Changed attributes to
					match new P5 Injury
					Status attributes
CD2	CD2	Number of			
		Motor Vehicles			
		Involved			
CD3	CD3	Number of			
		Motorists			
CD4	CD4	Number of			
		Non-Motorists			
CD5	CD5	Number of			
		Non-Fatally			
		Injured			
		Persons			
CD6	CD6	Number of			
		Fatalities			
CD7	CD7	Alcohol			
		Involvement			
CD8	CD8	Drug			
		Involvement			
CD9	CD9	Day of Week			

Person Derived and Linked Data Elements

Element 2012	Element Name	New definition	New attribute(s)	Comments
	Age			
	Driver License			
	Restrictions			
	Driver License			
	Status			
	Drug Test		Х	Deleted "and nicotine,
	Results			Aspirin, etc." from
				attribute "Other Drug
				(excluding post-crash
				drugs)"
	Injury Area			
	Injury			
	Diagnosis			
PL6	Injury	Х	Х	New data element.
	Severity			Attributes for this
				element may differ by
				state. Example of
				possible attributes:
				 Fatal
				 Serious
				Moderate
				Minor No Injury
				No Injury Unknown
		Age Driver License Restrictions Driver License Status Drug Test Results Injury Area Injury Diagnosis PL6 Injury	Age Driver License Restrictions Driver License Status Drug Test Results Injury Area Injury Diagnosis PL6 Injury X	Age Driver License Restrictions Driver License Status Drug Test Results Injury Area Injury Diagnosis PL6 Injury X X

Note: Data element linkage source references changed as appropriate.

Appendix C: Date and Time Formats

DATE

Numbers are always right justified. Use leading zeroes when necessary.

Subfield 1:	<u>Year</u>
nnnn	Year
7777	Permanent
8888	Indefinite
9999	Unknown
Subfield 2:	<u>Month</u>
01	January
02	February
03	March
04	April
05	May
06	June
07	July
08	August
09	September
10	October
11	November
12	December
77	Permanent
88	Indefinite
99	Unknown
Subfield 3:	<u>Day</u>
nn	Day of Month
77	Permanent
88	Indefinite
99	Unknown
EXAMPLES:	The fifth of March, nineteen ninety-two is coded 1992030

TIME

Subfield 1:	Hour_
nn	0-23, representing the time on a 24-hour clock
99	Unknown
Subfield 2:	<u>Minute</u>
nn	Minute
99	Unknown

EXAMPLES: 11:55 p.m. would be coded 2355, Midnight is coded 0000 and is the beginning of a new day, not the end of the preceding day.

Source: ANSI D20.1 Data Element dictionary for Traffic Records Systems

Appendix D: State, Province and FIPS Codes

Source: Numeric State and province codes based on FIPS PUB 10-3. Alphabetic national codes from FIPS PUB 10-3. Alphabetic and numeric codes for the states and outlying areas of the United States from FIPS PUB 5-2 (ANSI X3, 38-R1994), except for Provinces of Quebec (abbreviated QC) and Saskatchewan (abbreviated SK) source for province information came from provinces.

<u>United States (US)</u>							
AL	01	Alabama			MT	30	Montana
AK	02	Alaska			NE	31	Nebraska
AZ	04	Arizona	3		NV	32	Nevada
AR	05	Arkans	as		NH	33	New Hampshire
CA	06	Califor	nia		NJ	34	New Jersey
CO	08	Colora	do		NM	35	New Mexico
СТ	09	Connec	cticut		NY	36	New York
DE	10	Delawa	are		NC	37	North Carolina
DC	11	District	of Colu	mbia	ND	38	North Dakota
FL	12	Florida			ОН	39	Ohio
GA	13	Georgi	a		OK	40	Oklahoma
HI	15	Hawaii			OR	41	Oregon
ID	16	Idaho			PA	42	Pennsylvania
IL	17	Illinois			RI	44	Rhode Island
IN	18	Indiana	3		SC	45	South Carolina
IA	19	lowa			SD	46	South Dakota
KS	20	Kansas			TN	47	Tennessee
KY	21	Kentuc	ky		TX	48	Texas
LA	22	Louisiana			UT	49	Utah
ME	23	Maine			VT	50	Vermont
MD	24	Maryland			VA	51	Virginia
MA	25	Massachusetts			WA	53	Washington
MI	26	Michigan		WV	54	West Virginia	
MN	27	Minnesota		WI	55	Wisconsin	
MS	28	Mississippi		WY	56	Wyoming	
MO	29	Missou	ıri	DS 57 The U.S. Department of St			The U.S. Department of State
		AS	60	American Samoa			
		PZ	61	Panama Canal Zone			
		FM	64	Federated States of Micronesia			
		GU	66	Guam			
		MP	69	Northern Mariana Islands			
		PW	70	Palau			
		PR	72	Puerto Rico			
		UM	74	U.S. Minor Outlying Islands			
		MH	75	Marshall Islands			
		VI	78	Virgin Islands of the U.S.			S.
		WK	79	Wake Island			

Canada (CN)					
AB	01	Alberta	ON	08	Ontario
BC	02	British Columbia	PE	09	Prince Edward Island
MB	03	Manitoba	QC	10	Quebec
NB	04	New Brunswick	SK	11	Saskatchewan
NF	05	Newfoundland	ΥT	12	Yukon Territory
NT	06	Northwest Territory	NU	13	Nunavut
NS	07	Nova Scotia			
Mexico (MX)					
AG	01	Aguascalientes	MR	17	Moreios
BA	02	Baja California Norte	NA	18	Nayarit
BJ	03	Baja California Sur	NL	19	Nuevo Leon
CM	04	Campeche	OA	20	Oaxaca
CI	05	Chiapas	PB	21	Puebla
CH	06	Chihuahua	QU	22	Queretero de Arteaga
CU	07	Coahuila de Zaragoza	QR	23	Quintana Roo
CL	08	Colima	SL	24	San Luis Potosi
DF	09	Distrito Federal	SI	25	Sinaloa
DO	10	Durango	SO	26	Sonora
GT	11	Guanajuato	TB	27	Tabasco
GR	12	Guerrero	TA	28	Tamaulipas
HL	13	Hidalgo	TL	29	Tlaxcala
JL	14	Jalisco	VC	30	Veracruz-Llava
MX	15	Mexico	YU	31	Yucatan
MC	16	Michoacan de Ocampo	ZA	32	Zacatecas

Other Jurisdictions (OT)

OT 99 Jurisdictions other than States or provinces of the United States, Canada, and Mexico (includes Indian Reservations)

Note: Code with country and State or province. Where there is no chance of ambiguity, State or province codes may be used without the country code. (Note that State and province codes are unique within each country but may be duplicated in other countries.)

EXAMPLE: Alabama may be coded as USAL or US01. Chihuahua may be coded as MSCH or MX06.

Federal Information Processing Standards (FIPS) Codes for Locations

Standardized codes for States, counties, cities/towns are published by the National Bureau of Standards in the Federal Information Processing Standards (FIPS) Register.

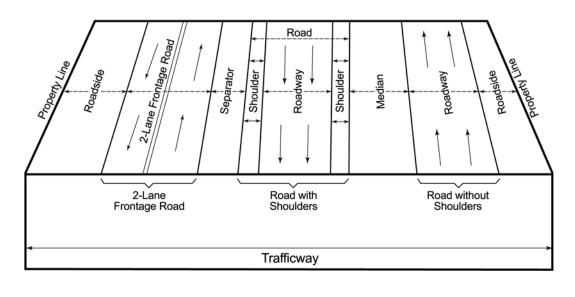
FIPS Publication 5-2 (May 1987): Codes for States, District of Columbia, and outlying areas

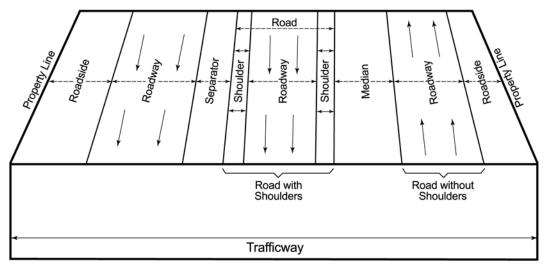
FIPS Publication 6-4 (August 31, 1990): Codes for Counties, County Equivalents of the States of United States, District of Columbia

FIPS Publication 8-6 (March 1995) Codes for: Metropolitan Statistical Areas (MSAs), Consolidated Metropolitan Statistical Areas (CMSAs), Primary Metropolitan Statistical Areas (PMASs), New England County Metropolitan Areas (NeCMAs)

FIPS Publication 10-4 (April 1995): Codes for Countries, Dependencies, Areas of Special Sovereignty, and Their Principal Administrative Divisions

Appendix E: Diagram of the Trafficway

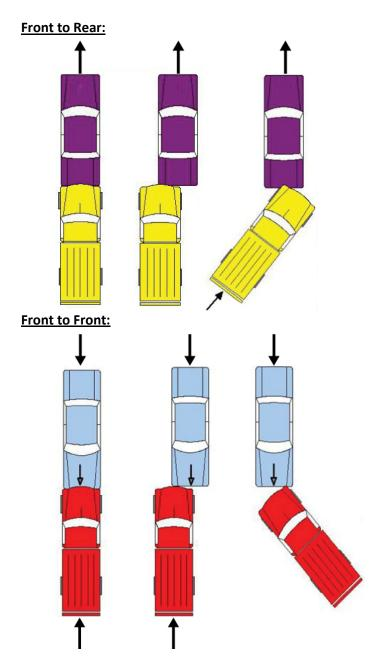




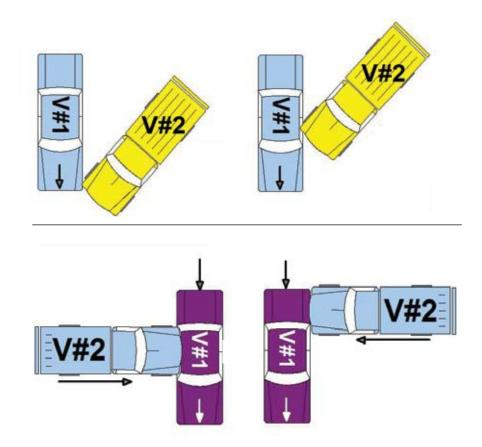
Source: ANSI D16.2-2007 Manual on Classification of Motor Vehicle Traffic Accidents, Seventh Edition

Appendix F: Manner of Collision

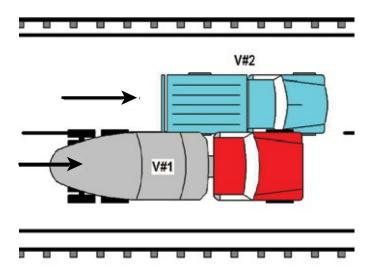
- Front to rear
- Front to front
- Angle
- Sideswipe, same direction
- Sideswipe, opposite direction
- Rear to side
- Rear to rear
- Other
- Unknown



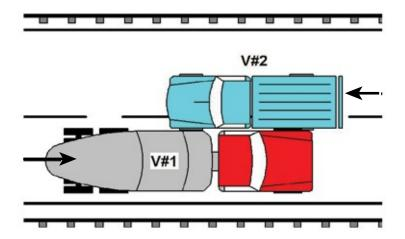
Angle:



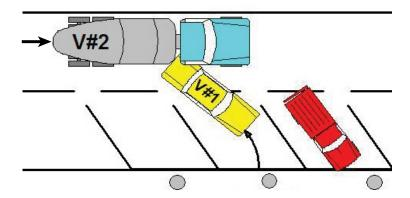
Sideswipe, Same Direction:



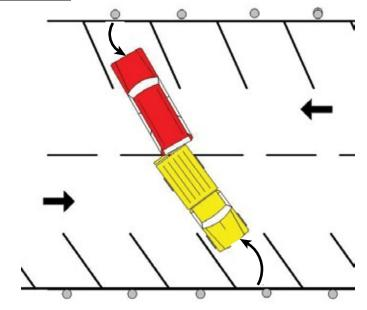
Sideswipe, Opposite Direction:



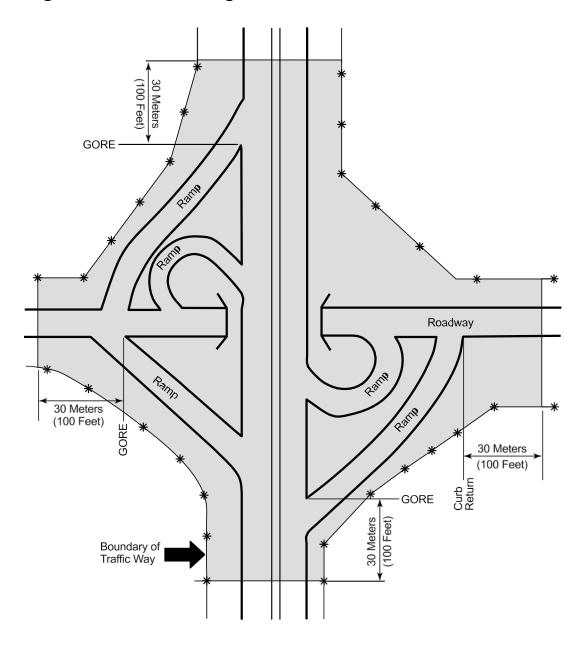
Rear to Side:



Rear to Rear:

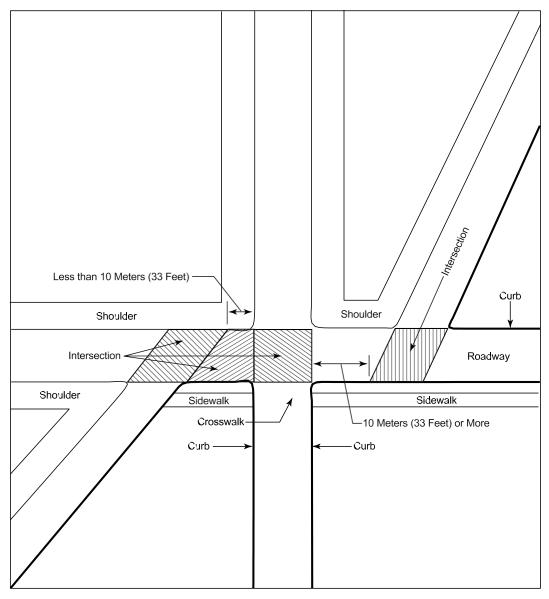


Appendix G: Diagram of an Interchange



Source: ANSI D16.2-2007 Manual on Classification of Motor Vehicle Traffic Accidents, Seventh Edition

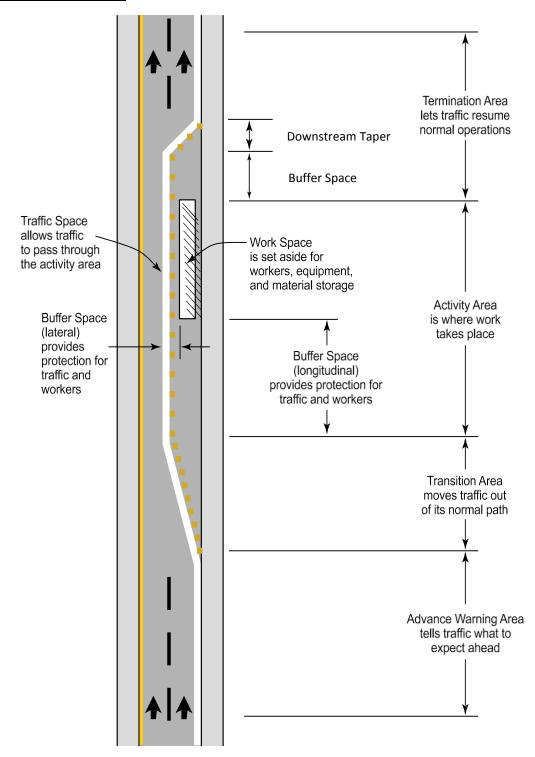
Appendix H: Diagram of an Intersection



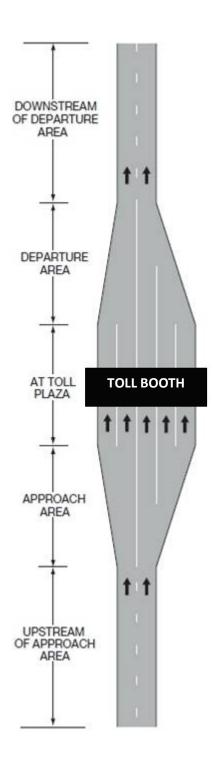
Source: ANSI D16.2-2007 Manual on Classification of Motor Vehicle Traffic Accidents, Seventh Edition

Appendix I: Diagrams of a Work Zone Area and Toll Booth/Plaza Area

Work Zone Area

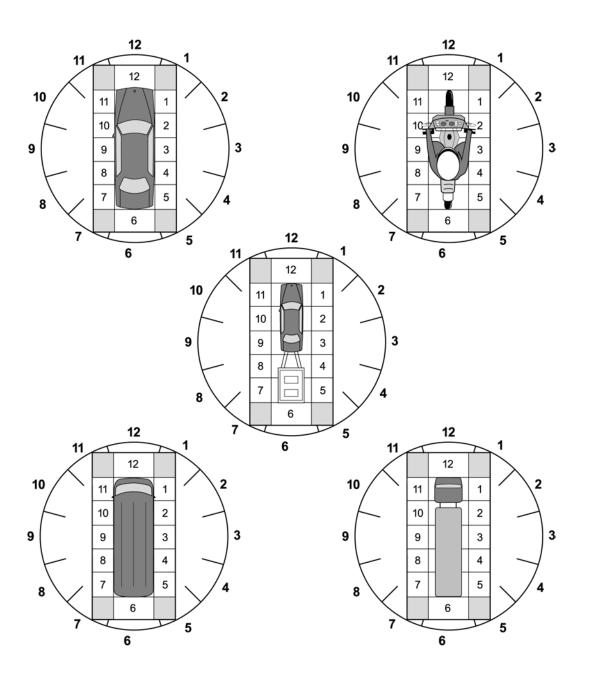


Toll Booth/Plaza Area




Source: FHWA

Appendix J: Clockpoint Diagrams for Different Types of Motor Vehicles



Source: FARS Coding Manual

Appendix K: Definitions for Truck Configurations and Placards



Source: FMCSA

TRUCK AND BUS CRASHES REPORTABLE TO FMCSA

REPORT A TRAFFIC CRASH IF IT INVOLVES...

Any truck that has a gross vehicle weight rating (GVWR) of more than 10,000 pounds or a gross combination weight rating (GCWR) of more than 10,000 pounds used on public highways

Any motor vehicle with seating to transport nine (9) or more people, including the driver's seat

Any motor vehicle displaying a hazardous materials placard (regardless **OR** of weight)

...AND RESULTS IN

A fatality: any person(s) killed in or outside of any vehicle (truck, bus, car, etc.) involved in the crash or who dies within 30 days of the crash as a result of an injury sustained in the crash

An injury: any person(s) injured as a result of the crash who immediately receives medical treatment away from the crash scene

vehicle (truck, bus, car, etc.) disabled as a result of the crash and transported away from the scene by a tow truck or other vehicle

A tow-away: any motor

Crashes involving commercial motor vehicles and some non-commercial motor vehicles must be reported on a State's crash report and to the FMCSA. A commercial motor vehicle is any motor vehicle that is used on a trafficway for the transportation of goods, property, or people in interstate or intrastate commerce.

INCLUDED:

Here are some examples of commercial and noncommercial operations that, when involved in a crash, should be included if they meet the criteria on the front of this card.

EXAMPLES:

- A trucking company or individual owner/operator hauling the goods of a business for a fee.
- A manufacturing company hauling its own products to retail stores, or a retail store delivering products to its buyers.
- 3. A farm hauling its produce to market.
- A motorcoach, airport shuttle, or hotel-owned shuttle bus or limousine service transporting passengers.
- 5. A government-owned truck or bus.
- A school bus transporting students to/from school or school-related activities.
- A rented or leased truck used to transport either commercial or personal goods.
- A truck or truck tractor owned and operated for commerce being used for a personal trip or to transport personal goods.

EXCLUDED:

Here are some examples of non-commercial operations that, when involved in a crash, should not be included.

EXAMPLES:

- A non-commercial horse owner transporting hay bales from his pasture on one side of the road to his stables on the other side of the road in a truck with a GVWR greater than 10,000 pounds.
- A homeowner carrying recyclables to a drop-off point in a personally owned pickup truck with a GVWR greater than 10,000 pounds.
- 3. A family of 10 persons taking a trip in the family's 12-person van.
- A personally owned pickup truck hauling a boat, horse or utility trailer with a GCWR greater than 10,000 pounds not operating in commerce or as part of a business.
- A family operating a personally owned and registered recreational vehicle or motor home.

How to Find the Responsible Carrier and Correct U.S. DOT

EXAMPLE 1: John Smith owns his own truck tractor, operating under John Smith Trucking. He contracts with White Manufacturing to take one of its trailers loaded with its goods from New York to Los Angeles.

Who is the Motor Carrier: A John Smith?

B. White Manufacturing?

John Smith is the motor carrier, because he is the entity that has agreed to carry this particular load.

EXAMPLE 3: John Smith, driving his truck tractor, leases his services to Polyester Chemical Company. Polyester directs Smith to deliver a semi-trailer from New York to St. Louis.

Who is the Motor Carrier:

A. John Smith?
B. Polyester?

In this case Polyester is the motor carrier, because it told Mr. Smith to take the particular load.

EXAMPLE 5: John Smith is driving a tractor owned by ABC Trucking, which has been leased to XYZ Trucking. XYZ uses the tractor to pull XYZ trailers in its regular shipping service.

EXAMPLE 2: John Smith, driving his truck tractor, utilizes a cargo broker, K&S Trucking, to obtain goods from Intermodal Inc. shipping company for his return trip back to New York.

Who is the Motor Carrier:
A. John Smith?

B. K&S Trucking?

B. K&S Trucking? C. Intermodal Inc.? John Smith is the motor carrier, because K&S transferred the load to him.

EXAMPLE 4: John Smith is driving a tractor/semi-trailer owned and operated by ABC Trucking.

Who is the Motor Carrier:

A. John Smith? B. ABC Trucking?

ABC Trucking is the motor carrier.

John Smith is just a driver for

ABC Trucking.

Who is the Motor Carrier:

A. John Smith?

B. ABC Trucking?
C. XYZ Trucking?

In this case XYZ is the motor carrier, because XYZ is directing the carrying of the load.

How to Find the Responsible Carrier and Correct U.S. DOT

SIDE OF THE VEHICLE



In most cases, this is good for name and number. Look for a number preceded by the letters: USDOT.



DON'T STOP

.keep on moving...

The information on the side of the truck may not be the U.S. DOT #, name, or address of the responsible motor carrier.

DRIVER INTERVIEW

Is the vehicle leased or rented?
 Who is the motor carrier.

responsible for this load?

3. Who is directing and controlling the movement of this vehicle?

4. Where is the motor carrier's principal place of business?





LEASE AGREEMENT

identifies the name of the lessee and their U.S. DOT #.



DRIVER'S LOG

contains the name of the motor carrier and the city and State for the carrier's principal place of business.



SHIPPING

PAPERS provide the name of the motor carrier responsible for the load, but not the carrier's U.S. DOT #.

NOTE: VEHICLE REGISTRATION

Generally good for identifying owner or registrant. CAREFUL: This may not be the responsible carrier! FMCSA WEB SITE: http://safer.fmcsa.dot.gov/CompanySnapshot.aspx is an excellent source for verifying a motor carrier's U.S. DOT #, legal name, "doing business as" name, physical address, and phone number.

Federal Motor Carrier Safety Administration



U.S. Department of Transportation www.fmcsa.dot.gov

Reporting Hazardous Materials Information

ACCURATE REPORTING SAVES LIVES

Data you collect is used to calculate risk assessment, determine response methods, and develop regulations. Vehicles carrying hazardous materials are required to carry shipping papers containing the HM Class and ID number (or name). Your Accident or Collision Report/Supplement may ask the following hazardous materials questions (exact wording will vary by State):

1. DOES THE VEHICLE HAVE A HAZARDOUS MATERIALS PLACARD? YES

Placards should be on all four sides of the vehicle For containers with bulk packages inside, if the required ID# marking is not visible, the transport vehicle must be marked on each side and each end. Some Common Placards

2. ENTER THE FOUR-DIGIT NUMBER (OR NAME) FROM THE PLACARD 1993

The four-digit number may be on an orange panel or a white "square-on-point" panel. If no four-digit number appears on the 1075 placard, enter the Placard Name.

1993 **_1760**

3. ENTER THE HAZARDOUS MATERIALS CLASS NUMBER FROM THE BOTTOM OF THE PLACARD 3

The Class Number can be a one- or two-digit number with a decimal in the middle. 5.1 It is critical for identifying and studying various type of hazardous materials involved in traffic crashes.

4. WAS HAZARDOUS CARGO RELEASED?

The intent of this question is to determine whether any of the **placarded material** was released or escaped from its transport container into the environment. Fuel or oil carried by the vehicle for its own use is NOT considered cargo and should not be reported in this section.

Nine Classes of Hazardous Materials



Class 2: Gases Divisions: 2.1, 2.2, 2.3

Class 3: Flammable Liquid and Combustible Liquid

1993

Class 4: Flammable Solid, Spontaneously Combustible, and **Dangerous When Wet**

Class 5: Oxidizer and Organic Peroxide





Class 6: Poison (Toxic) and **Poison Inhalation Hazard**



Class 7: Radioactive



Class 8: Corrosive



Class 9: Miscellaneous



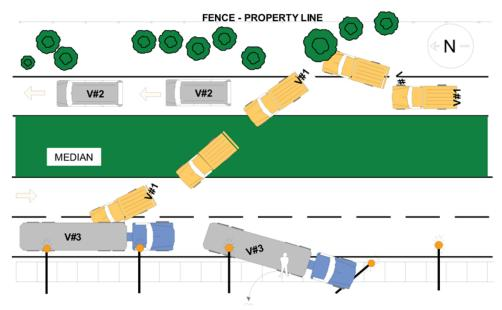
Dangerous

Federal Motor Carrier



U.S. Department of Transportation www.fmcsa.dot.gov

Appendix L: Sequence of Events Examples



NARRATIVE

V#1, a pickup, was traveling in the right-hand lane of northbound SR7 following V#2, a van. V#2 slowed suddenly. D#1 did not notice V#2 slowing in time and swerved to the right to avoid striking V#2. V#1 struck a tree off the right side of the road. V#1 veered off the tree and proceeded to cross over the center median grass striking V#3 traveling in the right-hand southbound lane injuring the driver of V#1.

After being struck by V#1, V#3 struck the curb on the right-hand side of the road, crossed over the sidewalk, and struck a pedestrian and then a light pole. V#2 did not know the accident had occurred and kept on driving.

VEHICLE 2 FROM DIAGRAM:

There would be no Sequence of Events recorded for this vehicle as it was a "non-contact" vehicle.

VEHICLE 1 SEQUENCE OF EVENTS (V20): VEHICLE 3 SEQUENCE OF EVENTS (V20):

Ran off Roadway — Right
Tree (Standing)

Reentering Roadway**

Cross Median

Motor Vehicle In-Transport

Curb

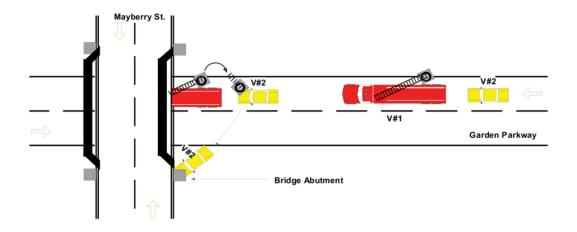
Ran off Roadway — Right**

Pedestrian

Motor Vehicle In-Transport

Utility Pole/Light Support

^{**}MMUCC recommends a minimum of four events be recorded on the crash report. For states that record only four, it is recommended that non-harmful events be eliminated first for crashes where more than four events occur in a vehicle's sequence.



NARRATIVE

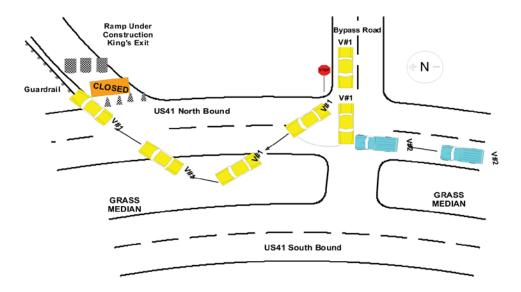
V#1, a fire truck returning from an emergency, was traveling west on Garden Parkway approaching the Mayberry Street underpass when a malfunction in the hydraulic system of its hook and ladder apparatus caused the ladder to raise and swing to the right of the vehicle. When V#1 went under the Mayberry Street overpass the ladder and bucket struck the bottom of the bridge, breaking off the top portion of the ladder. The ladder piece struck the right front quarter panel of V#2, which was following directly behind V#1. V#2 lost control and struck the underpass bridge abutment on the eastbound side of the road.

VEHICLE 1 SEQUENCE OF EVENTS (V20):

Equipment Failure Bridge Overhead Structure Cargo/Equipment Loss or Shift MV In-Transport

VEHICLE 2 SEQUENCE OF EVENTS (V20):

Struck by Falling Shifting Cargo or Anything Set in Motion Cross Centerline Ran off Roadway - Left Bridge Pier/Support



NARRATIVE

D#1 was stopped at the stop sign on the south end of the bypass road around the King's Mine Overpass construction. Upon entering US41 with the intention of crossing over the northbound lanes and then turning to the south, D#1 failed to see V#2 northbound on US41. V#2 struck the front driver's side of V#1 causing it to spin clockwise.

D#1 was either unconscious or disoriented. D#1 apparently had her foot on the accelerator and went approx. 1000 feet to the north in the median and then crossed over northbound US41.

After crossing the northbound lanes, V#1 started up the ramp at the King's Mine Interchange which is currently closed for construction. V#1 went head-on into the guardrail end on the west side of the ramp.

VEHICLE 1 SEQUENCE OF EVENTS (V20):

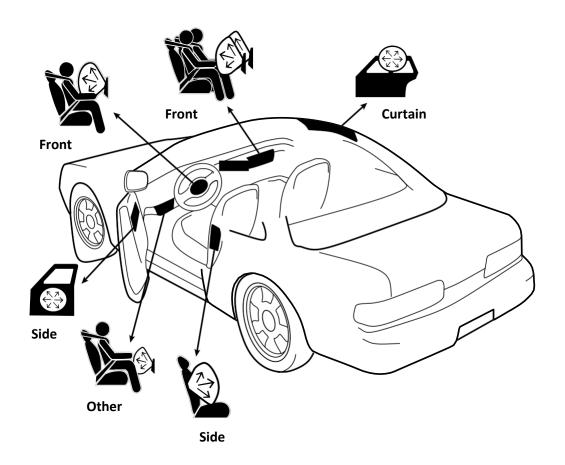
Motor Vehicle In-Transport Ran off Roadway — Left Reentering Roadway** Ran off Road - Right Guardrail End

VEHICLE 2 SEQUENCE OF EVENTS (V20):

Motor Vehicle In-Transport

^{**}In this example V#1 has more than 4 events in its sequence. If an event was dropped to get to four events, it is recommended that the non-harmful "reentering roadway" be eliminated as leaving the roadway on the left followed by leaving on the right would imply that the vehicle reentered.

Appendix M: Air Bags Diagram

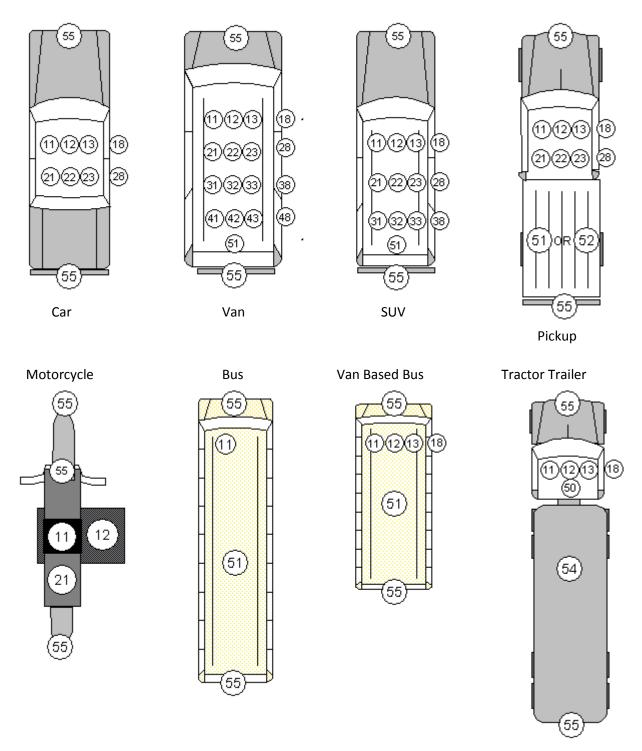


Appendix N: Seating Position

Example of FARS to MMUCCC Seating Position Translation

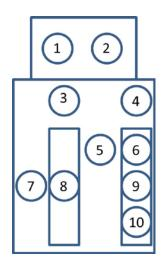
00	Non-Motorist
11	Front Seat – Left Side (Driver's Side)
12	Front Seat – Middle
13	Front Seat – Right Side
18	Front Seat – Other
19	Front Seat – Unknown
21	Second Seat – Left Side
22	Second Seat – Middle
23	Second Seat – Right Side
28	Second Seat – Other
29	Second Seat – Unknown
31	Third Seat – Left Side
32	Third Seat – Middle
33	Third Seat – Right Side
38	Third Seat – Other
39	Third Seat – Unknown
41	Fourth Seat – Left Side
42	Fourth Seat – Middle
43	Fourth Seat – Right Side
48	Fourth Seat – Other
49	Fourth Seat – Unknown
50	Sleeper Section of Cab (Truck)
51	Other Passenger in enclosed passenger or cargo area (includes passengers in 5th
	row of 15-seat, 5-row vans)
52	Other Passenger in unenclosed passenger or cargo area
53	Other Passenger in passenger or cargo area, unknown whether or not enclosed
54	Trailing Unit
55	Riding on Vehicle Exterior
99	Unknown

(See diagram of common vehicle types on next page.)



(Ambulance diagram next page)

Example of Conventional Ambulance, MMUCC Seating Position Translation



1	Front seat row, left (driver)
2	Front, right (passenger)
3	Second, middle (EMT seat at head of patient)
4	Second, right (patient reclining on bench seat)
5	Third, middle (Standing, unseated)
6	Third, right (Seated in forward most position on bench
	seat)
7	Fourth, left (EMT seat at side of patient)
8	Fourth, middle (Patient on stretcher/cot)
9	Fourth, right (Seated in center position on bench seat)
10	Other, right (Seated in rear most position on bench
	seat)

DOT HS 811 631 **July 2012** Department of Transportati I I
I Motor Car I
I I
I I
I I
I I 8718 070212 v4a